

airGR: a suite of lumped hydrological models in an R-package

Laurent Coron, Charles Perrin, Olivier Delaigue, Vazken Andréassian, Guillaume Thirel

▶ To cite this version:

Laurent Coron, Charles Perrin, Olivier Delaigue, Vazken Andréassian, Guillaume Thirel. airGR: a suite of lumped hydrological models in an R-package. EGU General Assembly, Apr 2016, Vienna, Austria. Geophysical Research Abstracts, 18, pp.1, 2016. hal-02603432

HAL Id: hal-02603432

https://hal.inrae.fr/hal-02603432

Submitted on 16 May 2020

HAL is a multi-disciplinary open access archive for the deposit and dissemination of scientific research documents, whether they are published or not. The documents may come from teaching and research institutions in France or abroad, or from public or private research centers.

L'archive ouverte pluridisciplinaire **HAL**, est destinée au dépôt et à la diffusion de documents scientifiques de niveau recherche, publiés ou non, émanant des établissements d'enseignement et de recherche français ou étrangers, des laboratoires publics ou privés.



airGR: a suite of lumped hydrological models in an R-package

GR is a family of lumped hydrological models designed for flow simulation at various time steps. The models are now available in a flexible R-package called airGR (Coron et al., 2016, in prep.). The models can easily be implemented on a set of catchments with limited data requirements.

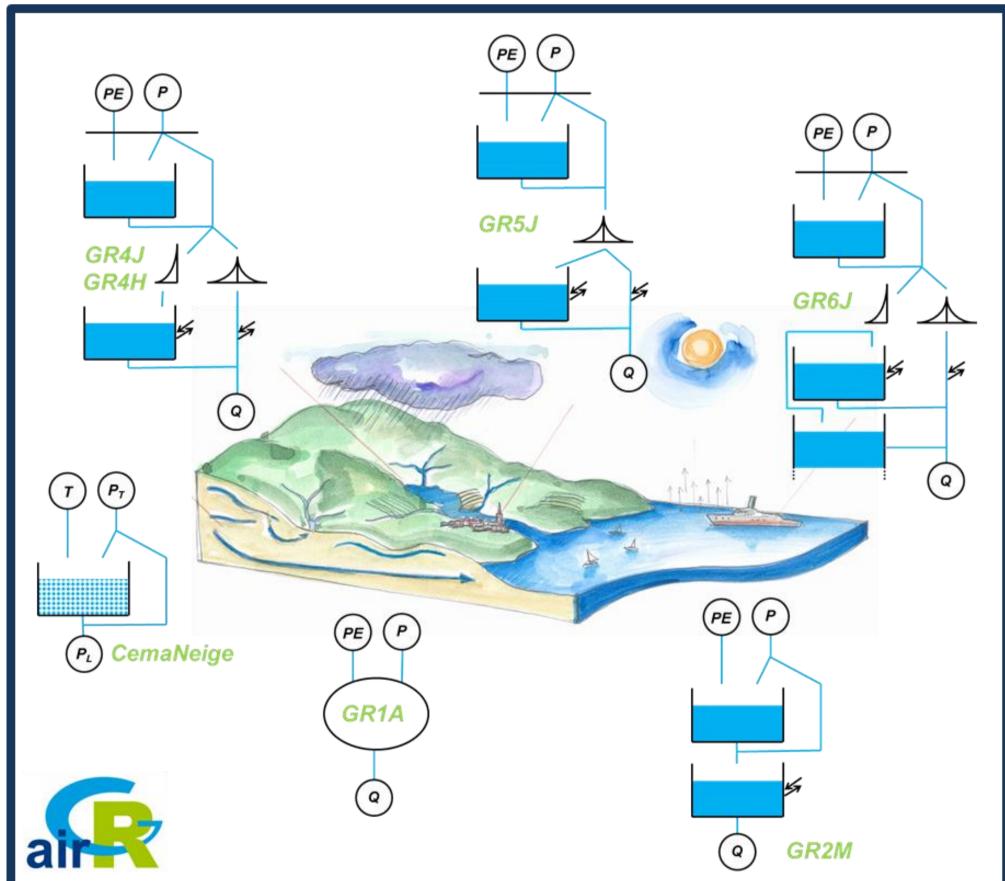
The GR hydrological models

The GR models were designed with the objective to be as efficient as possible for flow simulation at various time steps, ranging from hourly to interannual (Perrin et al., 2009).

The model structures were developed with the intention to have warranted complexity and limited data requirements. The models can be applied on a wide range of conditions, including snowy catchments thanks to the CemaNeige snow routine.

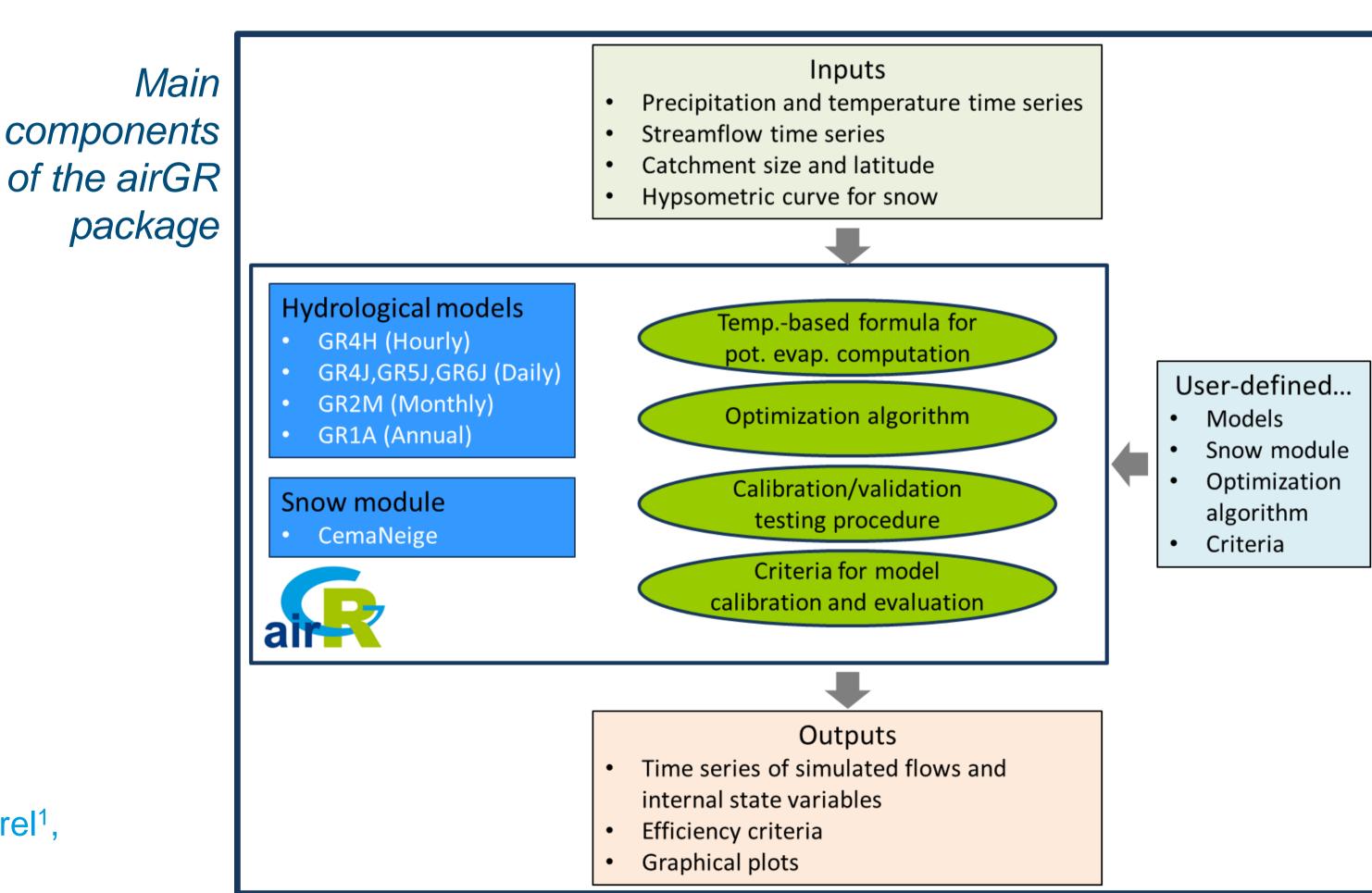
Schematic diagram of the GR models

www.irstea.fr

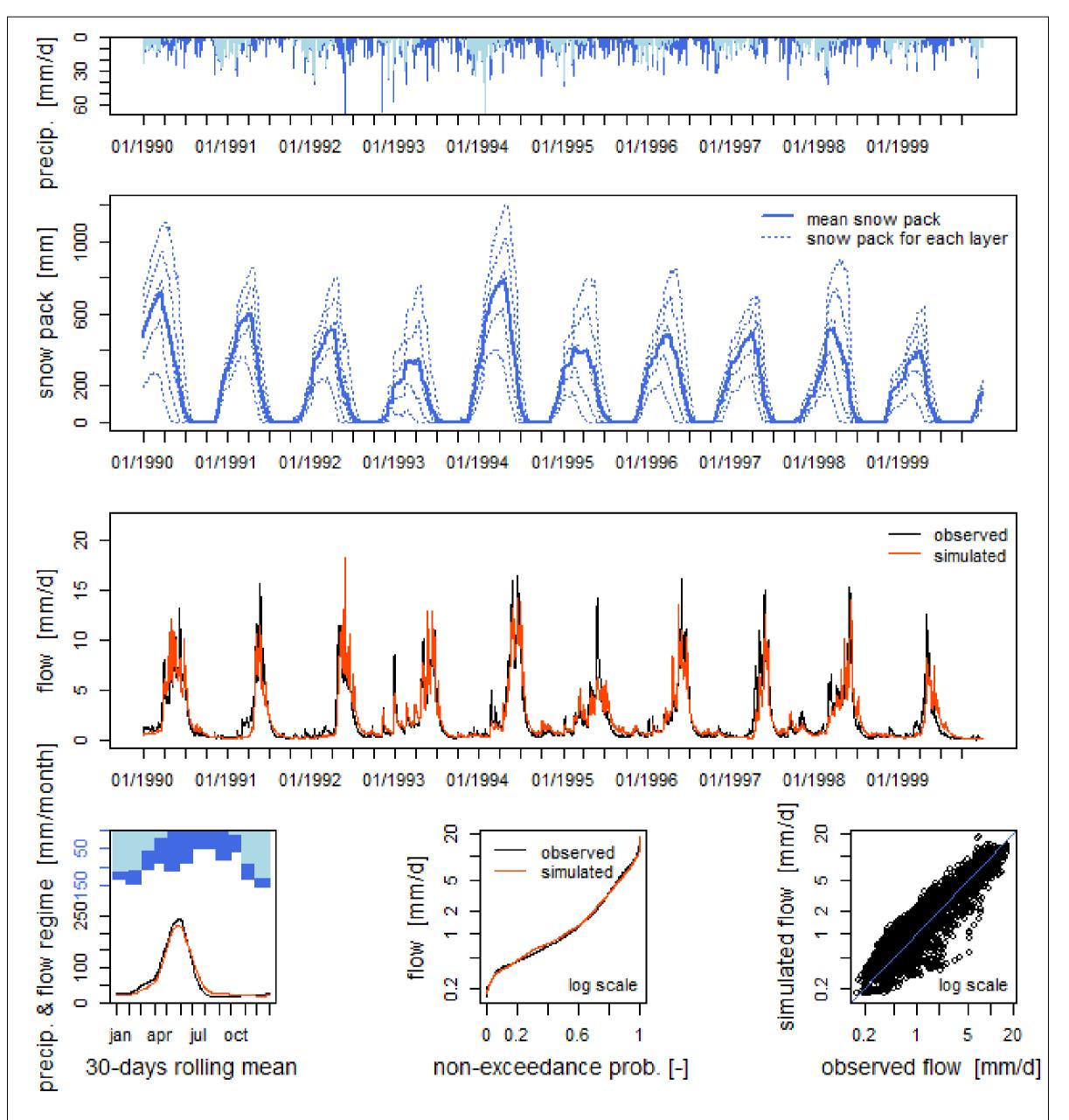


The airGR functionalities

- The R-package was designed to easily implement the proposed models on a set of study catchments
- Data requirements are limited to precipitation, temperature and streamflow time series
- The package includes one calibration procedure, testing options and a set of efficiency criteria
- Computation times are limited thanks to the use of fortran routines to run the models
- Outputs include numerical criteria, graphical plots and simulated time series of flows and internal state variables
- The package is flexible enough to include external user-defined models, efficiency criteria or optimization algorithms.



Example of graphical output produced by the airGR package. The GR4J and CemaNeige models were used here.



Download the airGR package

The airGR package is available after email registration on the following website: http://webgr.irstea.fr/airgr/?lang=en



Contacts:

Guillaume Thirel, <u>guillaume.thirel@irstea.fr</u> (poster presenter)

The airGR development Team, <u>airGR@irstea.fr</u> (for any question about the package)

Download the package: http://webgr.irstea.fr/airgr/?lang=en

L. Coron^{1,2}, C. Perrin¹, O. Delaigue¹, V. Andréassian¹ and G. Thirel¹,

1: IRSTEA, Hydrology Research Group (HBAN), Antony, France

References

Coron L., Perrin C., Delaigue O., Andréassian V., Thirel G., airGR: a suite of lumped hydrological models in an R-package, *Environmental Modelling and software*, in preparation.

Perrin C. C. Michel et V. Andréassian, 2009. A set of hydrological models (Chapter 16). *Environmental*

Perrin, C., C. Michel et V. Andréassian, 2009. A set of hydrological models (Chapter 16). *Environmental Hydraulics*. J. M. Tanguy. Paris, ISTE Ltd, John Wiley & Sons. Volume 2 Mathematical models: 493-509.

