

From food to energy: a spatialization continuum to assess the environmental impacts of collective biogas plants

Samuel Le Féon, Lynda Aissani, Thierry Bioteau, F. Giraud

► To cite this version:

Samuel Le Féon, Lynda Aissani, Thierry Bioteau, F. Giraud. From food to energy: a spatialization continuum to assess the environmental impacts of collective biogas plants. Exposition Universelle Milan 2015, May 2015, Milan, Italy. 2015. hal-02605705

HAL Id: hal-02605705 https://hal.inrae.fr/hal-02605705

Submitted on 16 May 2020

HAL is a multi-disciplinary open access archive for the deposit and dissemination of scientific research documents, whether they are published or not. The documents may come from teaching and research institutions in France or abroad, or from public or private research centers. L'archive ouverte pluridisciplinaire **HAL**, est destinée au dépôt et à la diffusion de documents scientifiques de niveau recherche, publiés ou non, émanant des établissements d'enseignement et de recherche français ou étrangers, des laboratoires publics ou privés.

From food to energy: a spatialization continuum to assess the environmental impacts of collective biogas plants

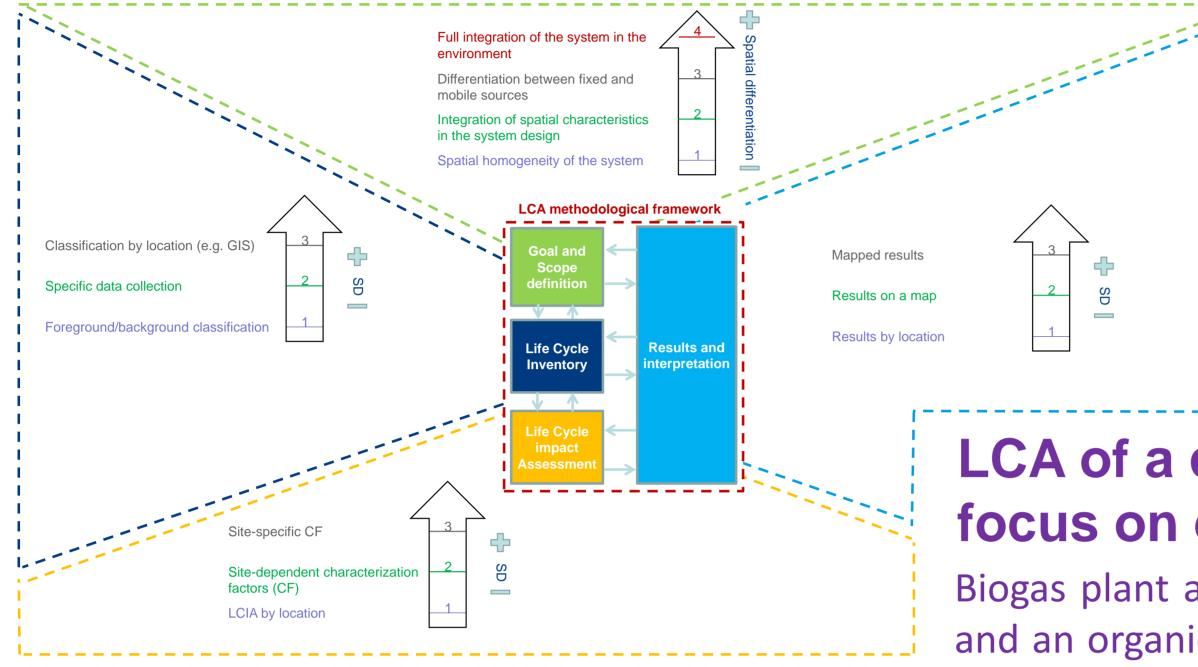
Samuel Le Féon^{1,2}, Lynda Aissani¹, Thierry Bioteau¹, Florian Giraud¹

- Irstea, centre de Rennes, 17 Avenue de Cucillé CS64427, 35044 Rennes, FRANCE
- Ecole des Métiers de l'Environnement, campus de Ker Lann, 35170 Bruz, FRANCE

An issue: Spatial issues for Territorially Anchored Systems (TAS) LCA

LCA presents limits to assess environmental performances of Territorially Anchored Systems (TAS). Indeed, such systems show many interactions with the territories/regions where they take place and operate. The framework of LCA is not suitable to use System Spatial Characteristics (SSC).

A solution: the spatialization continuum concept



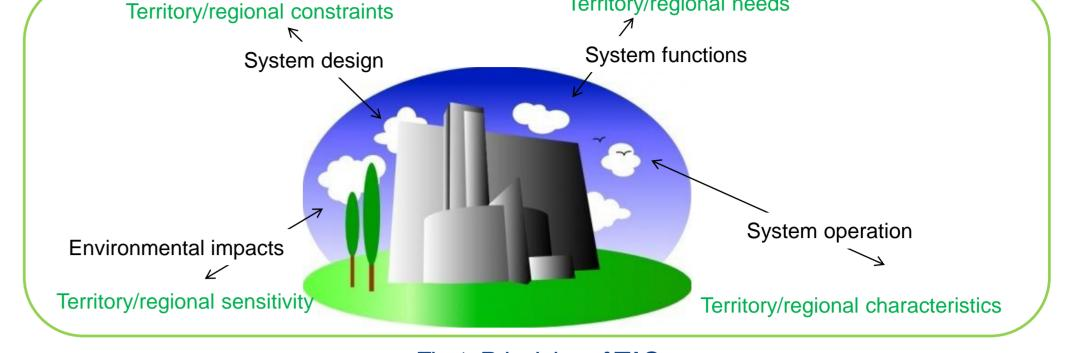


Fig 1: Principles of TAS

The spatialization continuum is an innovating conceptual framework which allows the consideration

Fig 2: Conceptual framework of spatialization continuum

of SSC throughout the LCA approach. It consists in the account of the interactions between the studied system and the territory where it takes place and operates in a homogenous and continuous way all over the four LCA methodological steps. For each LCA methodological step, the practitioner should integrate required SSC: the consideration of the needs and constraints of the territory to define the most relevant function of the system, the localization of the life cycle stages, spatialized characterization factors and therefore impacts results.

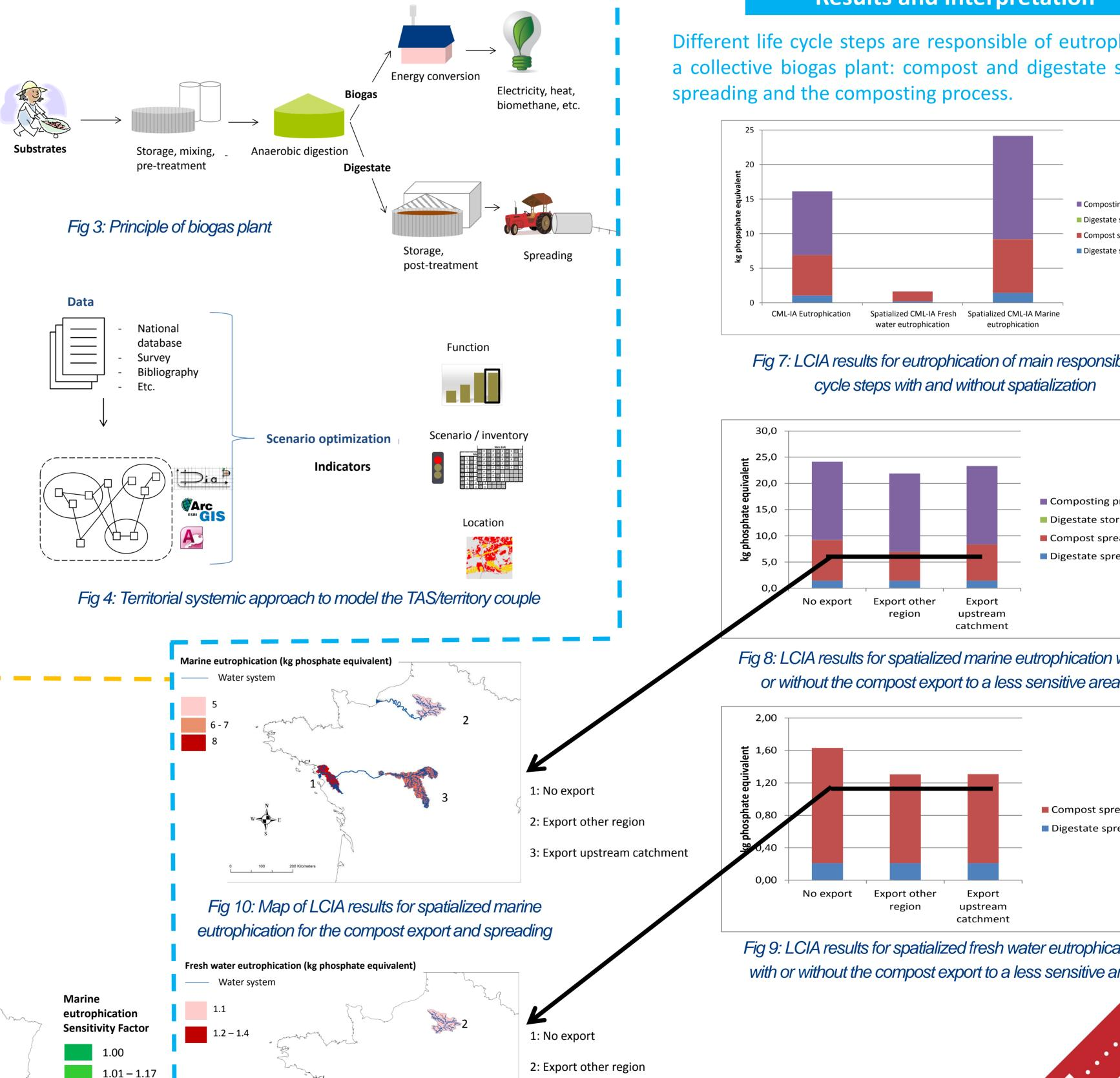
LCA of a collective biogas plant – A case study for spatialization continuum with a focus on eutrophication

Biogas plant aims to realize the anaerobic digestion of organic residues and produce renewable energy (biogas) and an organic fertilizer (digestate). Due to the local characteristics of organic residue deposit, renewable energy consumption, digestate spreading and nitrogen and phosphorus emissions, the eutrophication potential of this case study turns out to be highly territorially/regionally dependent.

Goal and scope definition

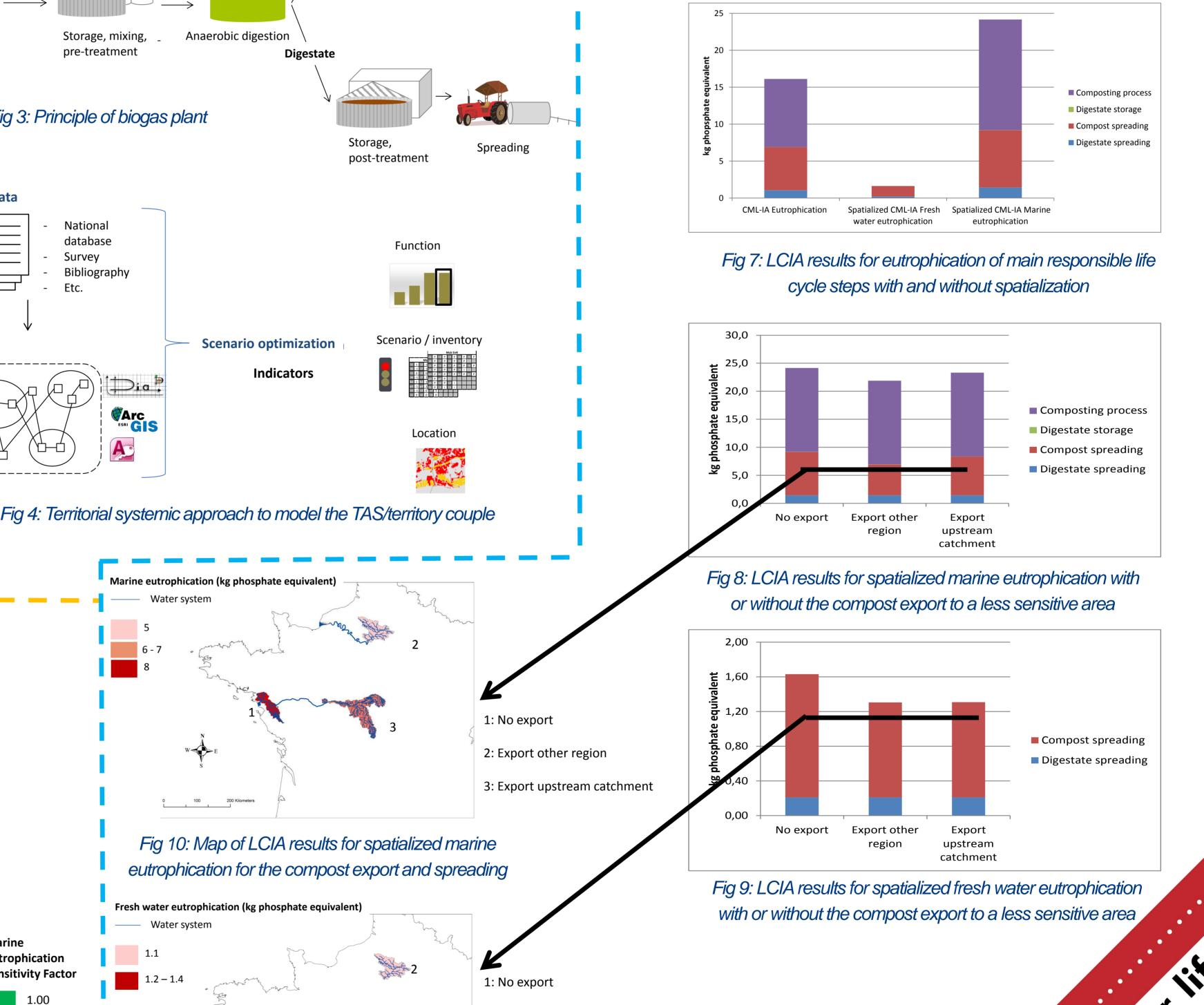
Life Cycle Inventory

Thanks to a territorial systemic approach, a more precise modeling for a more accurate and relevant environmental assessment.



Results and interpretation

Different life cycle steps are responsible of eutrophication for a collective biogas plant: compost and digestate storage and



Life Cycle Impact Assessment

 $CF = CF_{CML-IA} \cdot SF$

Use of sensitivity factor (SF) based on the concentration of chlorophyll_a in sea and fresh water

SF = 1 + ffor direct releases in fresh water and sea water

And

SF = 1 + f(1 - d/dmax)

for indirect releases in sea water (throughout fresh water system)

With

- f = frequency of threshold crossing of chlorophyll_a for each hydrographic sector
- d = distance of release source to the impacted sea sector
- dmax = maximal distance of fresh water system to the sea in France

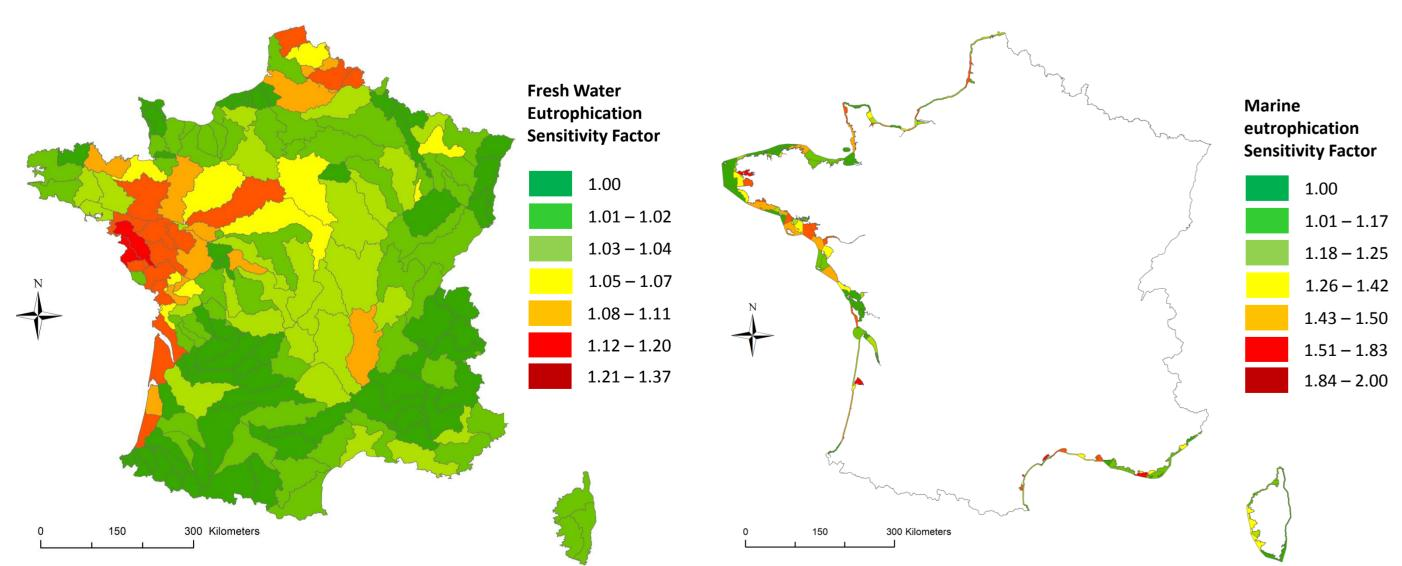


Fig 5: Map of SF for fresh water sectors in France

Fig 6: Map of SF for sea water sectors in France

3: Export upstream catchment

2: Export other region

Fig 11: Map of LCIA results for spatialized fresh water eutrophication for the compost export and spreading

Composting process is the main responsible of spatialized marine eutrophication So even if the compost is exported to a less sensitive area, results of spatialiazed marine eutrophication are high.

Conclusion and outlooks

Spatialization continuum is a relatively new mind creation in a perspective of advanced LCA to the LCM of a system/territory couple. It requires some research years and many applications to be judged doable and robust.

Contact us: samuel.le-feon@irstea.fr







European Commission

International conference

AT" October 2015, 00th October 2015

nreeding

Stresa, no,

chior

energy

