

The airGR galaxy: Hydrological tools around GR models

Olivier Delaigue, David Dorchies, Guillaume Thirel

▶ To cite this version:

Olivier Delaigue, David Dorchies, Guillaume Thirel. The airGR galaxy: Hydrological tools around GR models. IAHS-2022 Scientific Assembly, May 2022, Montpellier, France. , 2022. hal-03687216

HAL Id: hal-03687216 https://hal.inrae.fr/hal-03687216

Submitted on 3 Jun2022

HAL is a multi-disciplinary open access archive for the deposit and dissemination of scientific research documents, whether they are published or not. The documents may come from teaching and research institutions in France or abroad, or from public or private research centers. L'archive ouverte pluridisciplinaire **HAL**, est destinée au dépôt et à la diffusion de documents scientifiques de niveau recherche, publiés ou non, émanant des établissements d'enseignement et de recherche français ou étrangers, des laboratoires publics ou privés.

The airGR galaxy Hydrological tools around GR models

Olivier Delaigue¹, David Dorchies², Guillaume Thirel¹

1: Université Paris-Saclay, INRAE, HYCAR – Antony, France

2: G-EAU, Univ. Montpellier, AgroParisTech, BRGM, CIRAD, IRD, INRAE, Institut Agro – Montpellier, France

GR is a family of lumped hydrological models designed for flow simulation at various time steps. The models are freely available in an R package called airGR (https://hydrogr.github.io/airGR). airGR goes along with other R packages which allow performing data assimilation, modelling integrated water resources management, and teaching hydrological modelling.

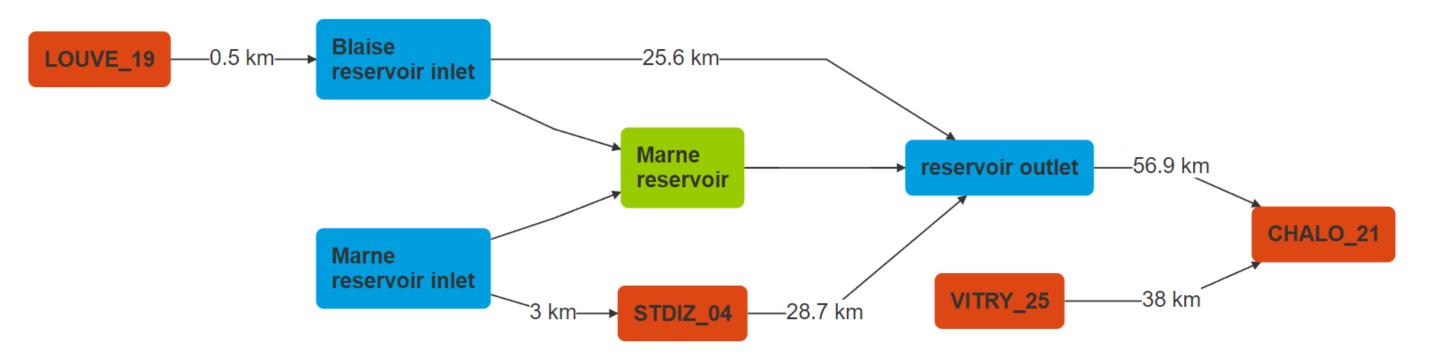
GR hydrological models

- Designed with the objective to be as efficient as possible for flow simulation at various time steps (from hourly to annual)
- Warranted complexity structures and limited data requirements
- Can be applied to a wide range of conditions, including snowy catchments (CemaNeige snow routine included)

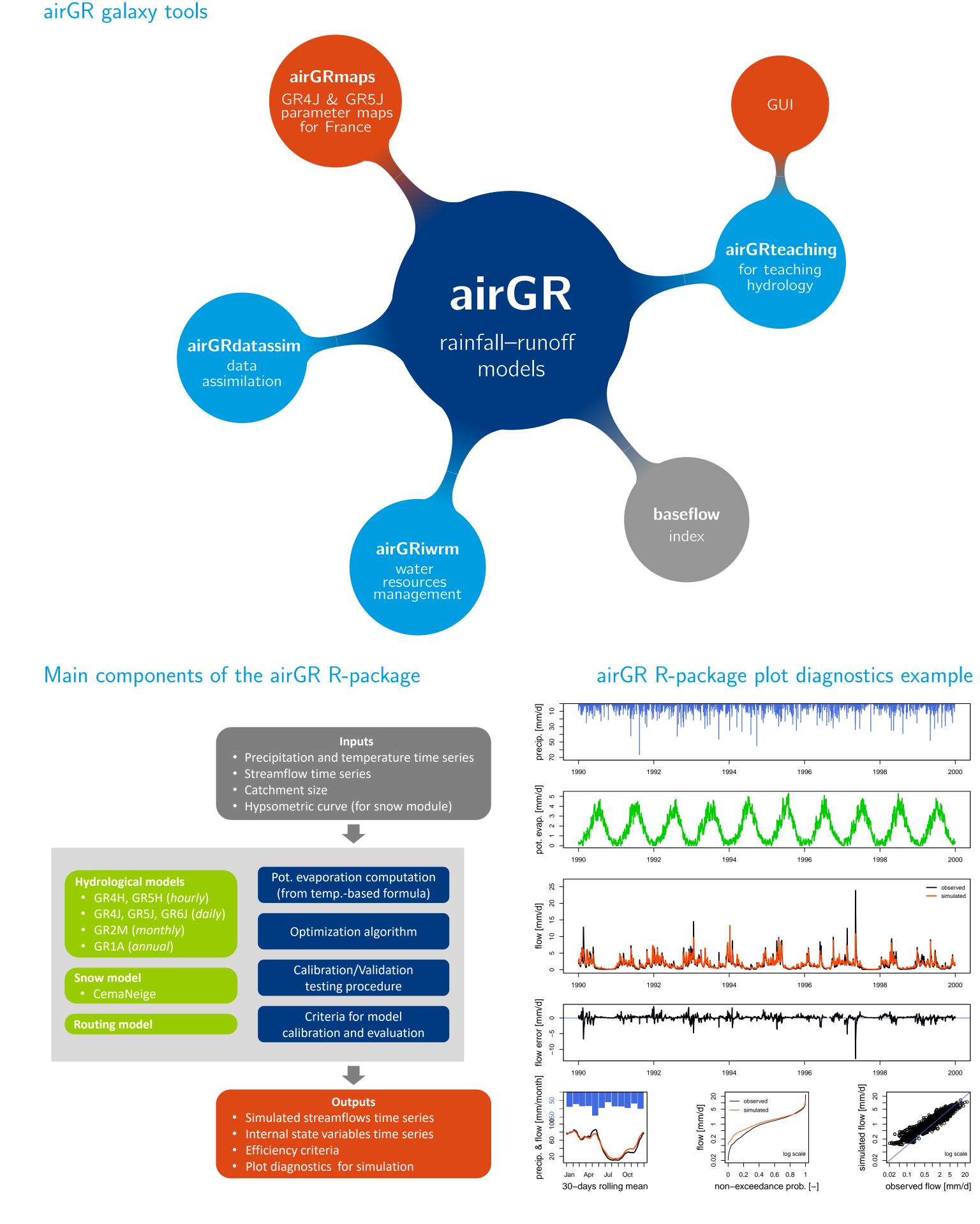
airGRiwrm R-package

- IAHS2022-105 | S4
- Simplifies the semi-distribution mode of the airGR package
- Integrates human influences and their managements

airGRiwrm R-package network diagram





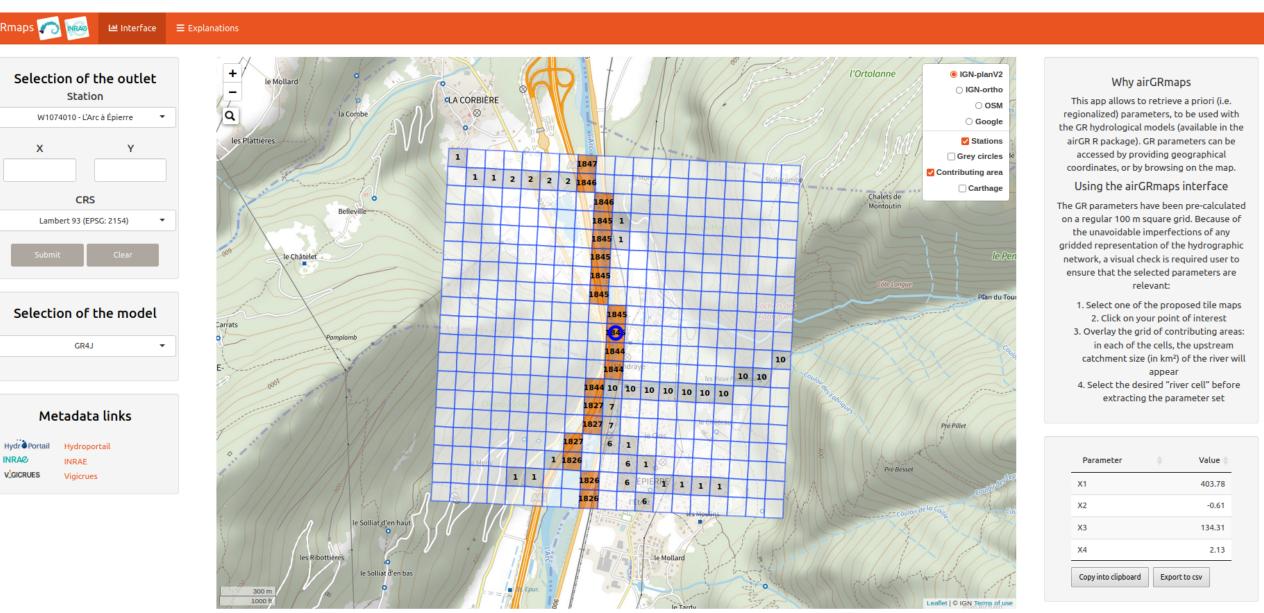


airGRmaps GUI

sunshine.inrae.fr

Parameter maps over France for GR4J & GR5J models for ungauged bassins available soon through a Shiny interface

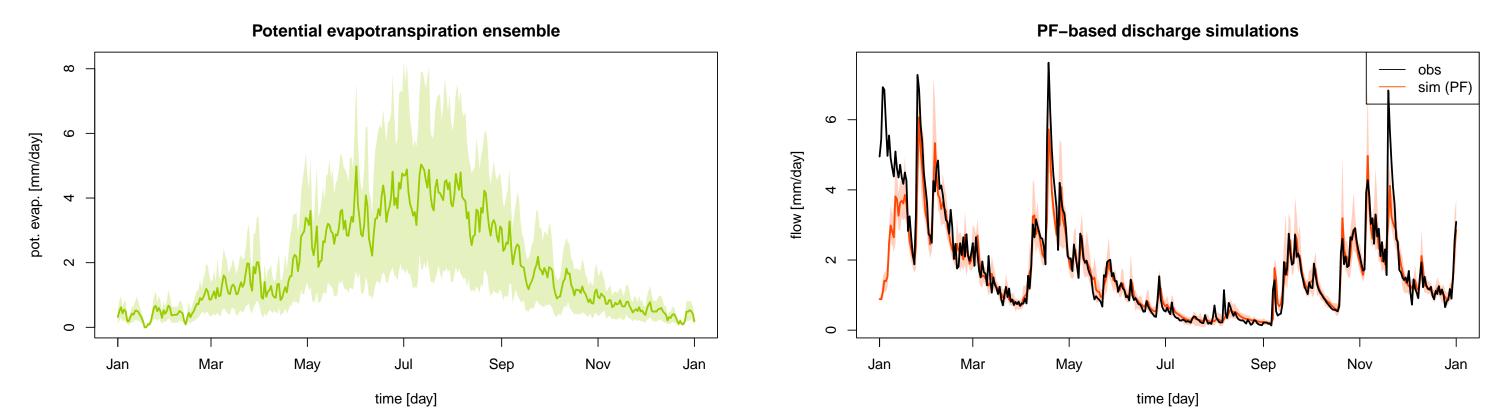
airGRmaps GUI to get parameter values of GR4J or GR5J all over France



airGRdatassim R-package

- Models:
 - only daily hydrological models (GR4J, GR5J & GR6J)
- Methods:
 - Ensemble Kalman Filter (EnKF)
 - Particle Filter (PF)
- Assimilated variable:
 - streamflow
- Specific perturbation procedures:
 - meteorological forcing uncertainties
 - model states

Perturbed PET & data assimilation simulation using the Particle Filter via airGRdatassim



baseflow R-package

airGRteaching GUI

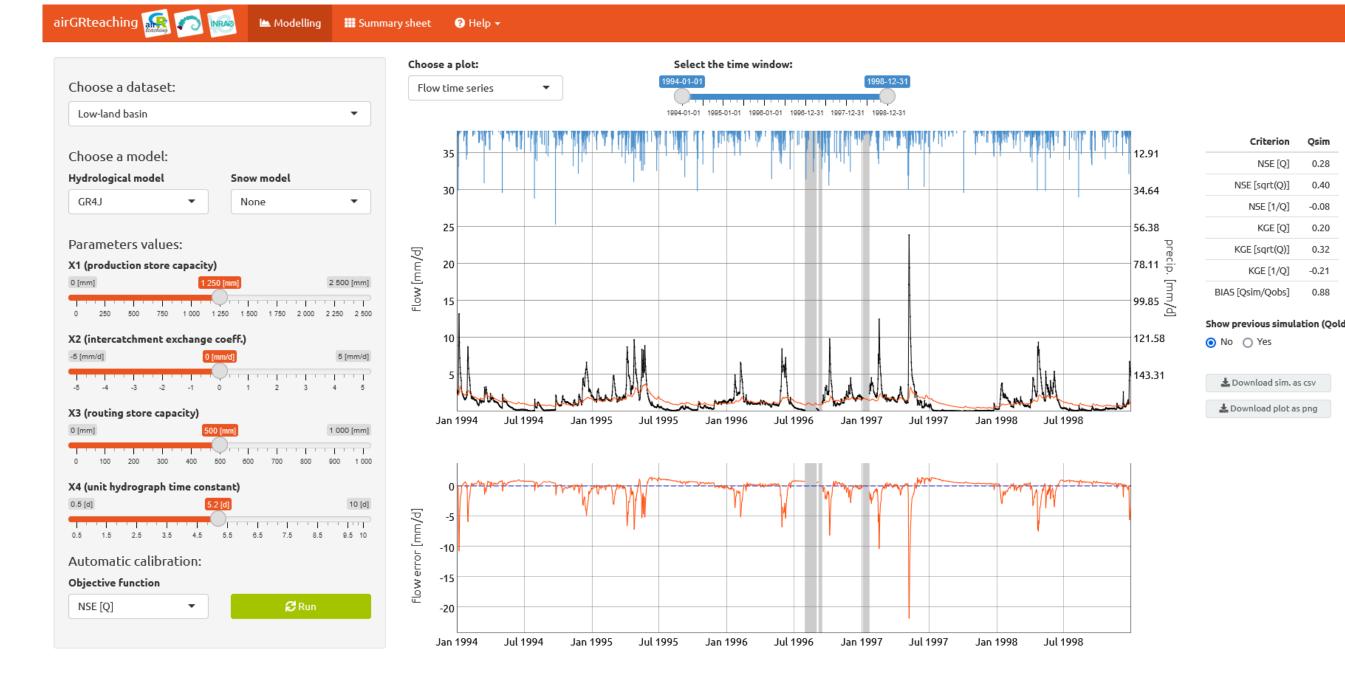
sunshine.inrae.fr

- Manual parameter setting and interactive graphs
- Automatic setting of parameters
- Visualization of the internal states of the models

airGRteaching R-package

- Simplified functions for hydrological modelling
- Static and interactive graphs
- ► GUI running on user time series

airGRteaching GUI to learn hydrological modelling



Computes hydrograph separation

References

- Coron, L., Delaigue, O., Thirel, G., Dorchies, D., Perrin, C. and Michel, C. (2022). airGR: Suite of GR Hydrological Models for Precipitation-Runoff Modelling. R package version 1.7.0. https://CRAN.R-project.org/package=airGR.
- Delaigue, O., Coron, L. and Brigode, P. (2022). airGRteaching: Teaching Hydrological Modelling with GR (Shiny Interface Included). R package version 0.2.13. https://CRAN.R-project.org/package=airGRteaching.
- Dorchies, D., Delaigue, O. and Thirel, G. (2022). airGRiwrm: 'airGR' Integrated Water Resource Management. R package version 0.6.1. https://CRAN.R-project.org/package=airGRiwrm.
- Génot, B., Delaigue, O., Andréassian, V. and Poncelet, C. (2020). airGRmaps: Mapping of GR model parameters in France (for ungauged basins). Web app, https://sunshine.irstea.fr/app/airGRmaps.
- Pelletier, A., Andréassian, V. and Delaigue, O. (2021). baseflow: Computes Hydrograph Separation, R package version 0.13.2. https://cran.r-project.org/package=baseflow.
- Piazzi, G. and Delaigue, O. (2021). airGRdatassim: Suite of Tools to Perform Ensemble-Based Data Assimilation in GR Hydrological Models. R package version 0.1.3. https://CRAN.R-project.org/package=airGRdatassim.

French National Research Institute for Agriculture, Food and Environment



airGR Development Team <airGR@inrae.fr>

IAHS Scientific Assembly - 29 May to 3 June 2022, Montpellier (France)