

# Land-use intensity mediates ecosystem service tradeoffs across regional social-ecological systems

Jiangxiao Qiu, Cibele Queiroz, Elena Bennett, Anna Cord, Emilie Crouzat, Sandra Lavorel, Joachim Maes, Megan Meacham, Albert Norström, Garry Peterson, et al.

# ▶ To cite this version:


Jiangxiao Qiu, Cibele Queiroz, Elena Bennett, Anna Cord, Emilie Crouzat, et al.. Land-use intensity mediates ecosystem service tradeoffs across regional social-ecological systems. Ecosystems and People, 2021, 17 (1), pp.264-278. 10.1080/26395916.2021.1925743. hal-04041573

HAL Id: hal-04041573 https://hal.inrae.fr/hal-04041573

Submitted on 22 Mar 2023

**HAL** is a multi-disciplinary open access archive for the deposit and dissemination of scientific research documents, whether they are published or not. The documents may come from teaching and research institutions in France or abroad, or from public or private research centers. L'archive ouverte pluridisciplinaire **HAL**, est destinée au dépôt et à la diffusion de documents scientifiques de niveau recherche, publiés ou non, émanant des établissements d'enseignement et de recherche français ou étrangers, des laboratoires publics ou privés.





# **Ecosystems and People**



ISSN: (Print) (Online) Journal homepage: <a href="https://www.tandfonline.com/loi/tbsm22">https://www.tandfonline.com/loi/tbsm22</a>

# Land-use intensity mediates ecosystem service tradeoffs across regional social-ecological systems

Jiangxiao Qiu, Cibele Queiroz, Elena M. Bennett, Anna F. Cord, Emilie Crouzat, Sandra Lavorel, Joachim Maes, Megan Meacham, Albert V. Norström, Garry D. Peterson, Ralf Seppelt & Monica G. Turner

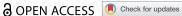
**To cite this article:** Jiangxiao Qiu, Cibele Queiroz, Elena M. Bennett, Anna F. Cord, Emilie Crouzat, Sandra Lavorel, Joachim Maes, Megan Meacham, Albert V. Norström, Garry D. Peterson, Ralf Seppelt & Monica G. Turner (2021) Land-use intensity mediates ecosystem service tradeoffs across regional social-ecological systems, Ecosystems and People, 17:1, 264-278, DOI: 10.1080/26395916.2021.1925743

To link to this article: <a href="https://doi.org/10.1080/26395916.2021.1925743">https://doi.org/10.1080/26395916.2021.1925743</a>

9	© 2021 The Author(s). Published by Informa UK Limited, trading as Taylor & Francis Group.	Published online: 01 Jun 2021.
	Submit your article to this journal $oldsymbol{C}^{\!$	Article views: 2752
Q	View related articles 🗹	Uiew Crossmark data ☑
4	Citing articles: 8 View citing articles 🗹	



RESEARCH TEN YEARS OF THE PROGRAM ON ECOSYSTEM CHANGE AND SOCIETY



# Land-use intensity mediates ecosystem service tradeoffs across regional social-ecological systems

Jiangxiao Qiu 👨 Cibele Queiroz 📵 , Elena M. Bennett 📵 , Anna F. Cord 📵 de, Emilie Crouzat 📵 f., Sandra Lavorel of, Joachim Maes oh, Megan Meacham oh, Albert V. Norström oh, Garry D. Peterson oh, Ralf Seppelt 60d and Monica G. Turneri

aSchool of Forest Resources & Conservation, Fort Lauderdale Research and Education Center, University of Florida, Davie, FL, USA; bStockholm Resilience Centre, Stockholm University, Stockholm, Sweden; Department of Natural Resource Sciences and McGill School of Environment, McGill University, Montreal, Canada; dDepartment of Computational Landscape Ecology, UFZ – Helmholtz Centre for Environmental Research, Leipzig, Germany; eChair of Computational Landscape Ecology, Institute of Geography, Technische Universität Dresden, Dresden, Germany; Laboratoire d'Ecologie Alpine, CNRS – Université Grenoble Alpes, Grenoble, France; University of Grenoble Alpes, INRAE, LESSEM, Grenoble, France; hEuropean Commission, Joint Research Centre, Ispra, Italy; Department of Integrative Biology, University of Wisconsin-Madison, Madison, WI, USA

#### **ABSTRACT**

A key sustainability challenge in human-dominated landscapes is how to reconcile competing demands such as food production, water quality, climate regulation, and ecological amenities. Prior research has documented how efforts to prioritize desirable ecosystem services such as food and fiber have often led to tradeoffs with other services. However, the growing literature has revealed different and sometimes contradictory patterns in ecosystem service relationships. It thus remains unclear whether there are generalizable patterns across socialecological systems, and if not, what factors explain the variations. In this study, we synthesize datasets of five ecosystem services from four social-ecological systems. We ask: (1) Are ecosystem service relationships consistent across distinct regional social-ecological systems? (2) How do ecosystem service relationships vary with land-use intensity at the landscape scale? (3) In case of ecosystem service tradeoffs, how does land-use intensity affect intersection points of tradeoffs along the landscape composition gradient? Our results reveal that land-use intensity increases magnitude of ecosystem service tradeoffs (e.g. food production vs. climate regulation and water quality) across landscapes. Land-use intensity also alters where provisioning and regulating services intersect: in high-intensity systems, food production and regulating services can be both sustained only at smaller proportions of agricultural lands, whereas in low-intensity systems, these services could be both supplied with greater proportions of agricultural lands. Our research demonstrates importance of considering multiple aspects of land uses (landscape composition and land-use intensity), and provides a more nuanced understanding and framework to enhance our ability to predict how land use alters ecosystem service relationships.

#### **ARTICLE HISTORY**

Received 9 July 2020 Accepted 29 April 2021

Odirilwe Selomane

#### **KEYWORDS**

Tradeoffs: synergies: landscape pattern; spatial pattern; landscape gradient; land system: multifunctionality

### Introduction

Sustaining ecosystem services and natural capital is fundamental to human society but challenged by anthropogenic modifications of the biosphere (Carpenter et al. 2009; Díaz et al. 2019). Humans have long managed our landscapes to produce desirable goods and services, such as food, fiber and timber products, to fulfil basic material needs (Imhoff et al. 2004; Ramankutty et al. 2008; Seppelt et al. 2014). However, these anthropogenic efforts to prioritize the supply of one or few services may negatively affect others due to tradeoff mechanisms (Rodríguez et al. 2006; Bennett et al. 2009; Cavender-Bares et al. 2015), thus compromising landscape multifunctionality (Mastrangelo et al. 2014; Hölting et al. 2019). Prominent examples include increased crop production at the expense of water quality (e.g. due to fertilizer use), carbon storage and water quantity tradeoffs (e.g. as a result of land-use change), and increased livestock production at the cost of soil carbon storage and biodiversity (e.g. at the high grazing intensity) (Rodríguez et al. 2006; Gerstner et al. 2014; Petz et al. 2014). Hence, understanding the land system multifunctionality and considering multiple ecosystem services holistically by addressing their interactions stands as a key challenge in landscape and natural resource management (Tallis and Polasky 2009; Qiu and Turner 2013; Ellis et al. 2019).

Over the past decade, a proliferation of research has revealed important relationships (i.e. tradeoffs and synergies) among provisioning, regulating and cultural services across a range of social-ecological systems and scales, as highlighted in several reviews and syntheses (e.g. Mouchet et al. 2014; Howe et al. 2014; Lee and Lautenbach 2016; Cord et al. 2017; Qiu 2019). However, different or even contradictory results have been reported. For example, Goldstein et al. (2012) showed tradeoffs between carbon storage and water quality across different land-use planning scenarios in O'ahu, Hawaii, whereas such tradeoffs were manifested as synergies in other regional watersheds in the U.S. (Nelson et al. 2009; Qiu and Turner 2013). Similarly, carbon storage and biodiversity were often characterized as synergies at national or global scales, but they showed mixed patterns and sometimes as tradeoffs at local scales (Anderson et al. 2009; Cimon-Morin et al. 2013; Palomo et al. 2019). Moreover, even the well-recognized tradeoffs between crop production and water quality can be context- and scale-dependent (Qiu et al. 2018b), evolve over time, and even shift towards synergies with proactive landscape management and policy interventions (Qiu et al. 2018a). Hence, it remains questionable whether patterns of ecosystem service relationships across distinct social-ecological systems can be generalizable. Such context- and scaledependency also underlies the importance of addressing factors and mechanisms that could shape the patterns and dynamics of ecosystem service relationships (Cord et al. 2017; Spake et al. 2017; Vallet et al. 2018; Dade et al. 2018; Seppelt et al. 2020).

Among all drivers of global environmental changes, land use is arguably exerting the most significant impacts on nature and its life-supporting services (IPBES 2019). Here, land use is broadly defined to encompass the composition (i.e. amount) and configuration (i.e. spatial arrangement) of land-use elements (such as natural vs. agricultural covers), as well as their intensity (such as the amount of human inputs including fertilizer and pesticide, crop diversity, fallow length, tillage, and harvesting approach) (Van Asselen and Verburg 2012; Seppelt et al. 2016; Beckmann et al. 2019). All these different aspects of land use can affect the simultaneous supply of multiple ecosystem services and hence drive their relationships, either directly or indirectly via altering biodiversity and functional composition that underpin ecosystem functions and services (Bennett et al. 2009; Lavorel and Grigulis 2012; Chillo et al. 2018).

Mounting theoretical and empirical studies have investigated the effects of land use on ecosystem service relationships. Specifically, intensive land uses to promote a small set of provisioning services (e.g. food production) may be accompanied by declines in other services (e.g. biodiversity, water quality, soil retention) (Qiu and Turner 2013; Seppelt et al. 2016; Felipe-Lucia et al. 2018; Beckmann et al. 2019). In addition, if land-use change has negative effects on biodiversity, then a range of services that depends upon biodiversity (e.g. pollination and pest control) will be threatened (Isbell et al. 2011; Cardinale et al. 2012; Allan et al. 2015; Seppelt et al.

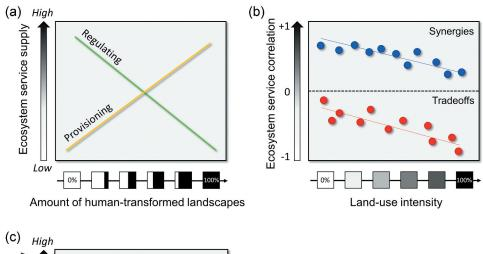
2020). Nonetheless, current understanding still remains patchy and is constrained to a particular set of services and/or systems. Moreover, few studies have investigated how different aspects of land use and their interactions affect ecosystem service relationships (e.g. response curves of multiple services to land-use gradients; Lindborg et al. 2017), especially in human-dominated landscapes where tradeoffs are more common. These knowledge gaps highlight the need for cross-study comparisons and a unified framework for synthesis (Meacham et al. 2016; Spake et al. 2017).

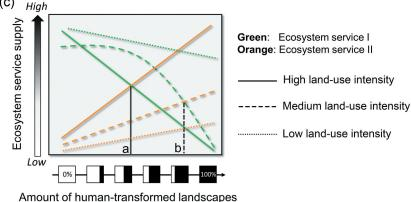
In this study, we propose three propositions (Figure 1) to demonstrate conceptually how land use could affect ecosystem services and their relationships, and test them by synthesizing datasets of ecosystem service indicators from deliberately selected regional social-ecological systems. We ask three research questions: (1) Are ecosystem service relationships consistent across distinct regional socialecological systems? (2) How do ecosystem service relationships vary with land-use intensity at the landscape scale? (3) In case of ecosystem service tradeoffs, how does land-use intensity affect the intersection points of tradeoffs (i.e. where two services are provided at the same relative level) along the landscape composition gradient?

# Proposed land-use effects on ecosystem service relationships

Previous regional and global assessments have suggested that, historically, human-domination of landscapes has increased provisioning services (e.g. food, fiber, and bioenergy products), and simultaneously reduced most regulating services (e.g. water and air purification, climate regulation, water flow regulation, and biodiversity) (Carpenter et al. 2009; Dittrich et al. 2017; Díaz et al. 2019). Hence, with the concept of 'space-for-time' substitution (Pickett 1989), it would be reasonable to expect that provisioning services could increase with the amount of human-transformation of landscapes (e.g. percent agricultural lands), and regulating services could exhibit the opposite pattern, leading to tradeoffs (Proposition 1, Figure 1(a)).

In addition, ecosystem service relationships could also vary with land-use intensity across different landscapes (i.e. areas of each case study region that range from several to thousands of km<sup>2</sup>). Specifically, ecosystem service tradeoffs may be more pronounced in areas or landscapes with greater land-use intensity (e.g. indicated as higher human inputs such as nutrients, or higher prioritization of certain provisioning services) (Petz et al. 2014; Gong et al. 2019) (Proposition 2, Figure 1(b)). On the other hand, synergies among ecosystem services may decline





**Figure 1.** Propositions regarding land-use effects on ecosystem service relationships. In panel A, we anticipate that the supply of provisioning services would increase with the composition of human-transformed landscapes (e.g. percent agricultural lands), but regulating services would show the opposite pattern, resulting in a tradeoff relationship. In panel B, we expect that the magnitude of ecosystem service tradeoffs would increase whereas the magnitude of ecosystem service synergies would decline with the degree of land-use intensity across landscapes. In panel C, for ecosystem service tradeoffs, we further anticipate that the intersection points (i.e. where multiple services are supplied at the same relative levels) will occur at the lower proportion of human-transformed landscapes when these are managed with higher intensities (i.e. intersection point a, Solid lines). In contrast, the intersection points would occur at the greater proportion of human-transformed landscapes when these are managed with lower intensities (i.e. intersection point b, Dash lines). Under the situation of very low land-use intensity (i.e. Dotted lines), the two ecosystem services may not even intersect, indicating the likelihood of achieving balanced supply of multiple services even with the high proportion of human-transformed landscapes.

with increasing land-use intensity, since intensive anthropogenic activities could weaken or decouple synergistic relationships among services (Vallet et al. 2018; Qiu et al. 2018b; Santos-Martín et al. 2019) (*Proposition 2*, Figure 1(b)). However, whether these patterns are robust across distinct regional social-ecological systems has not been fully tested.

Some ecosystem service tradeoffs can be inevitable, for example, due to biophysical constraints that limit multifunctionality or cause inherent tradeoffs (Cord et al. 2017). Hence, it is intriguing, from both scientific and practical standpoints, to identify where and how tradeoffs among ecosystem services could be lessened (i.e. multiple services are balanced at same relative levels) through deliberate landscape management. Based on our conceptual diagram (Figure 1(c)), where two ecosystem services intersect along the landscape gradient may indicate such balancing points in tradeoffs where no service is maximized or prioritized

at the expenses of another (i.e. both services were supplied at 'intermediate' levels). Hence, our final proposition (*Proposition 3*, Figure 1(c)) is centered on the intersection points of ecosystem service tradeoffs, inspired by Seppelt et al. (2016) who conceptualized 'biodiversity-agriculture production' tradeoffs a function of landscape composition, landscape configuration, and land-use intensity. Assuming all other context-dependencies remain constant, we anticipate that the intersection points for ecosystem services tradeoffs would occur at a lesser proportion of humantransformed landscapes if these are managed with higher intensities (Figure 1(c), solid line). In contrast, the intersection points would occur at a greater proportion of human-transformed landscapes if these are managed with lower intensities (Figure 1(c), dash line). Under extreme conditions of very low-intensity land use, there even may be no intersection points (Figure 1 (c), dotted line). Explicitly testing these propositions



and identifying the intersection points (or lack thereof) is a critical step to mitigate undesirable tradeoffs and balance the supply of diverse ecosystem services.

#### Materials and methods

We collated datasets from four well-studied regional social-ecological systems that quantified an equivalent suite of ecosystem service indicators (Table 1) and spanned the gradient of land uses and socialecological conditions needed to test our propositions (Figure 2). Two provisioning services (crop and

animal production), two regulating services (water quality and climate regulation), and one cultural service (outdoor recreation) were quantified in all selected study systems, except for climate regulation in the Norrström basin, Sweden. Our selection of services was based on: (1) their social-ecological importance; (2) the need to encompass a range of ecosystem service categories; and (3) most importantly, the availability, compatibility, and consistency of datasets across different studies. All datasets were contributed by the principal investigators of respective cases. Please refer to the original publications of

Table 1. Selected ecosystem services and their corresponding indicators collated from four regional case studies for this synthesis research.

	Biophysical indicators					
Ecosystem services	Norrström <sup>1</sup>	French Alps <sup>2</sup>	Montérégie <sup>3</sup>	Yahara <sup>4</sup>		
Provisioning service						
Crop production	Wheat production	Major crop production	Percent land dedicated to crop production	Major crop production		
Animal production	Livestock (cattle, pig and sheep) production	Major forage crop production	Pork production	Major forage crop production for livestock		
Regulating service	•					
Water quality	Nutrient retention capacity	Nutrient retention capacity	Drinking water quality	<sup>†</sup> Phosphorus runoff to surface-water		
Climate regulation	· <b>-</b> ′	Carbon storage (above- and below-ground, dead organic matter, soil C)	Aboveground carbon sequestration	Carbon storage (above- and below-ground, dead organic matter, soil C)		
Cultural service		, , ,	· ·	<i></i>		
Outdoor recreation	Outdoor recreational areas	Recreational potential index	Percent forest lands for recreation	Recreational score		

<sup>&</sup>lt;sup>†</sup>Inverse indicator, where greater value of indicators represents low supply of service and vice versa. Inverse indicator was transformed prior to data analysis so that the value of indicator positively correlates with the supply of ecosystem services.

References for datasets of ecosystem service estimates: (1) Norrström basin, Sweden (Queiroz et al. 2015); (2) French Alps, France (Crouzat et al. 2015); (3) Montérégie, Canada (Raudsepp-Hearne et al. 2010); (4) Yahara watershed, USA (Qiu and Turner 2013).

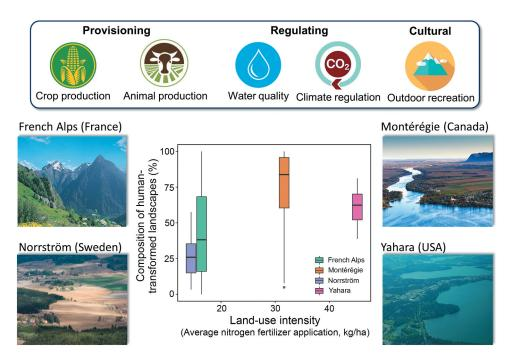


Figure 2. Land-use characteristics (i.e. landscape composition and land-use intensity) of all case studies and their supplied ecosystem services that are included in our synthesis.

<sup>&#</sup>x27;-' indicates no data available for this ecosystem service.

each study for details on data source, quantification approach, and accuracy assessment for ecosystem services (Table 1) (Raudsepp-Hearne et al. 2010; Qiu and Turner 2013; Queiroz et al. 2015; Crouzat et al. 2015).

All ecosystem services were quantified using biophysical indicators that capture key ecological properties and processes that underlie the supply of each service (Qiu et al. 2019). It is worth noting that, for each given case, indicators of all ecosystem services were quantified independently (e.g. using independent data sources, methods, etc.) and therefore no underlying factors (e.g. land use/cover) would confound their relationships, with the exception of crop production in one case (i.e. Montérégie). Because indicators used to quantify ecosystem services were often determined by local contexts, specific researchers, and data availability, it is not surprising that the indicators generally differ across studies and systems (Feld et al. 2009; Reyers et al. 2013). Nonetheless, all indicators were comparable and contributed to different aspects of human well-being (Table 1). For example, crop and animal production were quantified using the amount of major crops and livestock produced; water quality was assessed with indicators reflecting the capacity of landscapes to retain nutrients that would otherwise contaminate water bodies; climate regulation was estimated using the amount of carbon stored in major pools; and outdoor recreation was quantified based on the primary factors contributing to the recreational uses, accessibility, or quantity of resources dedicated to providing recreational benefits to humans. Having a harmonized set of indicators across studies may be more ideal, but it is challenging. However, given the nature of these indicators and our understanding of the systems, we expect that our choices of indicators will minimally affect the correlations observed among services and thus our qualitative conclusions.

Prior to analysis, all indicators of ecosystem services were summarized to municipality, subwatershed, or equivalent units - a spatial scale at which land-use effects are manifested and where land management often takes place (Qiu and Turner 2015). For each case study, we then standardized indicators of all ecosystem services to 0-1 scale, and transformed as necessary so that higher values corresponded to greater service supply, following Qiu and Turner (2013). For each study, we also collected data on: (1) landscape composition (i.e. the amount of land use such as agricultural lands), whose data was contributed by each case study; and (2) land-use intensity (i.e. quantified using nitrogen fertilizer application), whose data was derived from a global dataset compiled by Potter et al. (2011). We did not consider landscape configuration because prior studies suggested that landscape composition played

a dominant role in affecting these services (Qiu and Turner 2015; Lamy et al. 2016), and composition also constrains configuration (Gardner et al. 1987; Gustafson 1998). Moreover, with the appreciation of multiple aspects of land-use intensity (e.g. farm size, labor, harvest method and frequency, and chemical use) (Turner and Doolittle 1978; Rasmussen et al. 2018; Meyfroidt et al. 2018; Beckmann et al. 2019), we chose nitrogen fertilization as a proxy because: (1) it is a key indicator commonly used to analyze landuse intensity effects on the environment (Kleijn et al. 2009); (2) it has been widely used in our selected case studies to improve yields; and (3) it is publicly available.

To address our first question, we calculated the Spearman rank correlation for all possible combinations of ecosystem service pairs (i.e. 10 pairs total) and compared the magnitude and direction of relationships across case studies. Spearman rank correlation was chosen because of its robustness to non-normality and potential outliers (Li et al. 2017). To address our second question on how ecosystem service relationships vary with land-use intensity across landscapes, we first categorized the pair of ecosystem services into 'tradeoff' group if it is predominated by negative correlations, or as 'synergies' if predominated by positive correlations. We then plotted Spearman rank correlations against the landuse intensity indicator (mean nitrogen fertilizer application calculated in each case) with fitted linear regressions for each group (i.e. tradeoffs vs. synergies) of ecosystem service pairs. To address our third question, within each case study, we first plotted indicators of paired ecosystem services against percent agricultural lands and fitted with regression lines, and then determined where these two response curves intersected. We focused this analysis on selected pairs of provisioning vs. regulating services where tradeoffs were most dominant. Intersection points along the composition gradient of agricultural lands were further compared across regional socialecological systems to test our proposition on how landscape-level land-use intensity affects intersection points of ecosystem service tradeoffs. To further test whether our results were robust to the spatial scale of analysis, we conducted a supplementary sub-regional analysis. Due to constraints on high-resolution nitrogen fertilizer data, we limited this analysis to the Yahara watershed (i.e. one of our case studies). Specifically, we first categorized all subwatersheds within the Yahara into high- or low-intensity groups using locally relevant threshold of mean nitrogen fertilizer of 40 kg N ha<sup>-1</sup> yr<sup>-1</sup>. We then plotted standardized ecosystem service indicators against percent agricultural lands to determine and compare the intersection points between two groups of high- vs. low-intensity subwatersheds. All analyses



were performed in R statistics software 3.3 (R Core Team 2016).

#### **Results**

# Ecosystem service relationships across social-ecological systems

Relationships between most pairs of ecosystem services varied across the four case studies included in our analyses (Table 2). For example, positive correlations were found between crop and animal production across most studies but not for the French Alps (Table 2). In addition, seemingly well-recognized tradeoffs between crop production and water quality services were only revealed in the Montérégie and Yahara watershed, whereas these two services showed as synergies in the French Alps and marginally positive in the Norrström basin. Similarly, animal production also exhibited context-dependent relationships with climate regulation and outdoor recreation services. Further, mixed correlations (either positive, negative, or no relationships) were found between water quality vs. climate regulation and outdoor recreation services (Table 2), with subvariations different stantial across regional landscapes.

Consistent relationships, nonetheless, did exist for certain pairs of ecosystem services. If not accounting for the insignificant correlations (at  $\alpha = 0.05$ ), crop production showed consistent tradeoffs with climate regulation and outdoor recreation, and animal production showed consistent tradeoffs with water quality. Our analysis also revealed consistent synergies between climate regulation and outdoor recreation services across all included social-ecological systems.

# Effects of land-use intensity on ecosystem service relationships

The magnitude of ecosystem service tradeoffs (i.e. negative Spearman correlations) increased with our indicator of land-use intensity (mean nitrogen

fertilizer application) across all ecosystem service pairs and case studies (P = 0.001) (Figure 3). For certain pairs of ecosystem services (e.g. crop production vs. outdoor recreation), relationships even shifted from synergies towards tradeoffs as land-use intensity increased. However, no significant relationships were found between the magnitude of ecosystem service synergies (i.e. positive Spearman correlations) and land-use intensity (P = 0.16)(Figure 3).

# Land-use intensity mediating intersection points of ecosystem service tradeoffs

Two provisioning services (crop and animal production) were positively associated with the proportion of human-transformed landscape (i.e. agricultural lands) across all studies (all P < 0.05) (Figure 4). Two regulating services (climate regulation and water quality) were negatively associated with percent agricultural lands across all studies (all P < 0.05) (Figure 4), except for water quality in the French Alps and Norrström basin.

Based on the simultaneous response curves of paired ecosystem services to percent agricultural lands, our results further revealed that land-use intensity altered where provisioning and regulating services intersected and were supplied at similar relative levels. For example, intersection points for production-climate regulation' tradeoffs occurred at ~35-40% of agricultural lands in the Yahara and Montérégie (both high-intensity systems), whereas these two services did not even intersect in the French Alps (a low-intensity system) (Figure 4). Similar patterns were observed for crop production and water quality (Figure 4): these two ecosystem services intersected at ~40-50% of agricultural lands in the Yahara and Montérégie, but did not even show as tradeoffs in the French Alps and Norrström basin (where these two services increased with the amount of agricultural lands). Tradeoffs of animal production vs. climate regulation and water

Table 2. Spearman rank correlations for all possible combination of pairs of ecosystem services across studies. Level of significance: \*\*\* p < 0.001, \*\* p < 0.01, \* p < 0.05. Abbreviations for ecosystem services: Crop - Crop production; Animal -Animal production; Water - Water quality; Climate - Climate regulation; Recreation - Outdoor recreation.

Ecosystem service pairs	Norrström (N = 60)	French Alps (N = 2181)	Montérégie (N = 137)	Yahara (N = 21)
Crop vs. Animal	0.67***	-0.28***	0.46***	0.77***
Crop vs. Water	0.11	0.41***	-0.17*	-0.70***
Crop vs. Climate	_	-0.48***	-0.89***	-0.41*
Crop vs. Recreation	0.13	-0.33***	-0.69***	-0.55**
Animal vs. Water	0.07	-0.11***	-0.42***	-0.32
Animal vs. Climate	-	0.53***	-0.35***	-0.34
Animal vs. Recreation	-0.02	0.25***	-0.13	-0.54*
Water vs. Climate	-	-0.22***	0.09	0.73***
Water vs. Recreation	-0.22	-0.27***	0.07	0.68***
Climate vs. Recreation	-	0.48***	0.76***	0.70***

<sup>&#</sup>x27;-' indicates no available data.

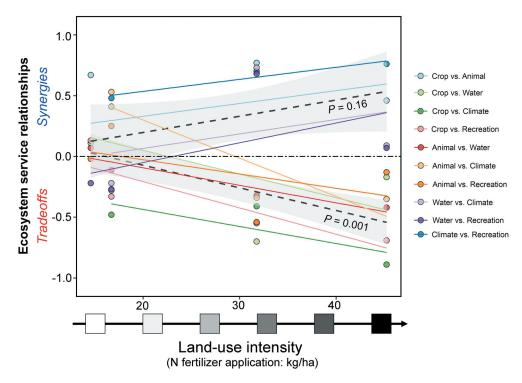


Figure 3. Ecosystem service relationships (i.e. tradeoffs or synergies quantified as the Spearman rank correlations) in response to land-use intensity across all possible combination of ecosystem service pairs and case studies. Pairs of ecosystem service relationships are color-coded, and fitted separately with linear regressions. Abbreviations of ecosystem services: Crop - Crop production; Animal - Animal production; Water - Water quality; Climate - Climate regulation; Recreation - Outdoor recreation. Black dashed lines are fitted linear regressions with significance tests.

quality services were similar to those of crop production: intersection points of tradeoffs occurred at the low proportion of agricultural lands in the highintensity systems like Yahara, but in the lowintensity systems they did not even show as tradeoffs or occurred at the greater proportion of agricultural lands (Figure 4).

Supplementary sub-regional analysis in the Yahara watershed showed similar results (Figure 5). For each pair of tradeoffs between provisioning and regulating services, intersection points occurred at the smaller proportion of agricultural lands for subwatersheds characterized as low-intensity, or even did not intersect for the case of 'crop production-water quality' tradeoffs (Figure 5(b)). In contrast, for subwatersheds characterized as high-intensity, the intersection points for tradeoffs occurred at the much greater proportion of agricultural lands. In tandem, these results were thus robust at the two spatial scales of analyses.

## **Discussion**

Our research reveals that while most ecosystem service relationships are context-dependent, the magnitude of ecosystem service tradeoffs (e.g. food production vs. climate regulation and water quality) increases with land-use intensity. Furthermore, for ecosystem service pairs with tradeoffs, we show that land-use intensity mediates the point along the landscape gradient where the two services intersect. With high-intensity land uses, food production and regulating services can be both sustained only with less dominance of agricultural lands at the landscape scale, whereas with low-intensity land uses, these services can be sustained with greater dominance of agriculture. Collectively, our synthesis supports the previously outlined three propositions and demonstrates the importance of considering multifaceted aspects of land use in driving ecosystem services and their relationships.

Overall magnitude and direction for the majority of ecosystem service relationships vary strongly across regional social-ecological systems, including those seemingly well-documented 'crop production-water quality' tradeoffs, and 'water quality-recreation' synergies (Vesterinen et al. 2010; Power 2010). Ecosystem service relationships occur due to: (1) responses to common drivers (e.g. management, nutrient, climate, biodiversity, etc.), and/or (2) interactions among services (Bennett et al. 2009; Cord et al. 2017). Hence, such context-specific ecosystem service relationships likely reflect the different social and biophysical drivers across case studies (Reyers et al. 2013; Bennett et al. 2015; Spake et al. 2017). For instance, high fertilizer and human inputs may be the primary driver for 'crop production-water quality' tradeoffs in Yahara and Montérégie (Raudsepp-Hearne et al. 2010; Qiu and Turner 2013). In contrast, less intensive management

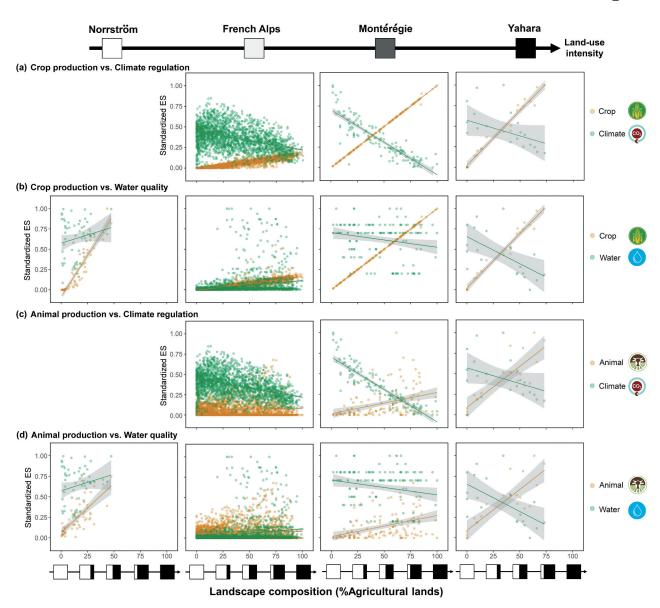


Figure 4. Intersection points for tradeoffs between provisioning vs. regulating ecosystem services examined in this analysis: (a) Crop production vs. Climate regulation; (b) Crop production vs. Water quality; (c) Animal production vs. Climate regulating; and (D) Animal production vs. Water quality. All ecosystem service indicators are standardized to scale of 0–1 (with zero as lowest and one as highest supply), and then plotted against the composition of agricultural lands (x-axes) for all case studies. All four cases (shown as column) are presented from left to right along the gradient of low-to-high intensity of land uses at the landscape scale. Abbreviations of ecosystem services: Crop – Crop production; Animal – Animal production; Water – Water quality; Climate – Climate regulation; Recreation – Outdoor recreation.

practices and overall low productivity (as compared to high industrialized production systems) in the French Alps may explain why this tradeoff does not occur in that region (Crouzat et al. 2015). Our results align with previous research revealing the context-dependent bio-diversity-ecosystem service relationships (Duncan et al. 2015), as well as scenario-based studies showing the divergence and dynamics in ecosystem service relationships that is characterized by drastically different social-ecological factors (Koh and Ghazoul 2010; Goldstein et al. 2012; Oteros-Rozas et al. 2015, Pereira et al. in review, Felipe-Lucia et al. in review).

Our results also identify a small set of consistent tradeoffs among ecosystem services, such as crop production-climate regulation (i.e. carbon storage) and outdoor recreation, as reported previously (West et al. 2010; Turner et al. 2014; Lee and Lautenbach 2016; Qiao et al. 2019). These intrinsic tradeoffs could arise from: (1) biophysical processes (e.g. CO<sub>2</sub> emissions and carbon releases associated with agricultural production) linking services that are constant across systems (Bennett et al. 2009); or (2) responses to common drivers of land use, where increased cultivated lands for crop production reduces natural habitats that store more carbon and provide greater recreational opportunities (West et al. 2010; Renard et al. 2015). Our synthesis cannot rule out other factors (e.g. scale, methodologies) (Grêt-Regamey et al. 2014; Raudsepp-Hearne and Peterson 2016) and their relative importance for the consistency or context-dependence in

# Low land-use intensity High land-use intensity

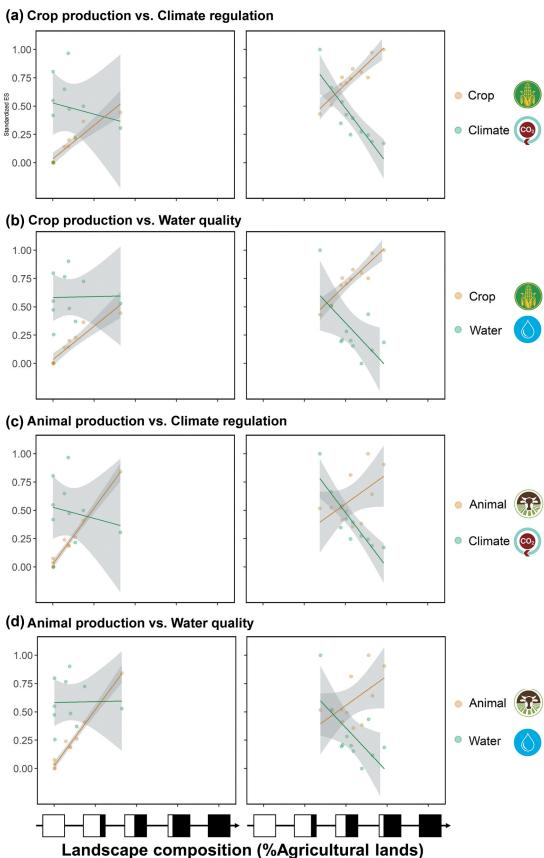


Figure 5. Intersection points for tradeoffs between provisioning vs. regulating ecosystem services in the Yahara watershed between two groups of low- vs. high-intensity subwatersheds: (a) Crop production vs. Climate regulation; (b) Crop production vs. Water quality; (c) Animal production vs. Climate regulating; and (d) Animal production vs. Water quality. All ecosystem service indicators are standardized to scale of 0–1 (with zero as lowest and one as highest supply), and plotted against the composition of agricultural lands (x-axes) of the subwatersheds. Abbreviations of ecosystem services: Crop – Crop production; Animal – Animal production; Water – Water quality; Climate – Climate regulation; Recreation – Outdoor recreation.

ecosystem service relationships. However, our results suggest caution for extrapolating findings from other studies and the need to identify context-specific ecosystem service relationships for local management.

Our results also demonstrate that land-use intensity could amplify existence and magnitude of tradeoffs between food production vs. regulating (water quality, climate regulation) and cultural services (outdoor recreation). Land-use intensity (quantified here by nitrogen fertilizer application) may alter ecosystem service tradeoffs through two possible pathways (Felipe-Lucia et al. 2018): (1) biogeochemical, where excess applications of nitrogen fertilizer for boosting crop yields can involve tradeoffs with water quality through nitrogen losses (e.g. via runoffs, subsurface drainage, leaching etc.) (Jaynes et al. 2001; Zhang et al. 2007; Power 2010; Mueller et al. 2014). These responses can also be nonlinear in some cases-i.e. fertilization application beyond a certain point would result in negligible increase in yields but substantial nitrogen losses (DeFries et al. 2004); and (2) biological, where nitrogen addition could drive biodiversity loss and shift functional composition of vegetation, especially in natural and seminatural landscapes (Bai et al. 2010; Allan et al. 2015). Such alterations in biotic communities and plant functional traits can result in tradeoffs with services underpinned by species such as outdoor recreation and other cultural services (Lavorel and Grigulis 2012; Graves et al. 2017), as well as by diversity-driven ecosystem functions (Cardinale et al. 2012; Mitchell et al. 2013; Isbell et al. 2017). It is important to note that these are non-exclusive and nonexhaustive pathways. It is likely that both of them, or others that are not mentioned here, would act in concert, with often one pathway as dominant over others. Our findings also suggest that excessive nitrogen deposition, as identified in many regions worldwide (Vitousek et al. 1997; Galloway et al. 2008; Bobbink et al. 2010), may increase the historical 'background' (or baseline) magnitude of ecosystem service tradeoffs.

Our study further reveals interactive effects of multiple aspects of land uses on ecosystem service relationships. Seppelt et al. (2016) proposed a conceptual framework to synthesize multi-dimensional land-use effects (e.g. composition, configuration, and intensity) on the tradeoffs between agricultural production and biodiversity conservation. While focusing on multiple services, our results provide empirical support for this conceptual synthesis (Seppelt et al. 2016). On the spectrum of low-intensity systems, food productionregulating service tradeoffs can be balanced or even reversed; in other words, these services can be possibly achieved at relatively same levels with a high proportion of agricultural lands. In contrast, in high-intensity systems, food production and regulating services can only be balanced at the low amount of agricultural lands (Figure 4). Our findings on the intersection points suggest different land-use alternatives for mitigating tradeoffs and achieving multifunctionality in

production landscapes: low input-high composition (of agricultural lands), vs. high input-low composition (of agricultural lands). These combinations of contrasting and multifaceted land-use effects have important management implications, especially when altering one aspect of land use is more challenging than another in different land-use archetypes (Václavík et al. 2013). For instance, in regions with intensive, large-scale cropping systems (e.g. Midwestern U.S., North China Plain), reducing agricultural lands (e.g. via restoring hedgerows and riparian buffers interspersed across the landscape) (Tscharntke et al. 2005; Kremen et al. 2007; Schulte et al. 2017) or decreasing land-use intensification at the landscape scale could help balance food production and other crucial regulating services. In contrast, in areas dominated by heterogeneous and often fragmented smallholder farming systems (e.g. Africa) where scarifying cultivated lands is not feasible, sustainable intensification (e.g. via proper uses of agro-chemicals or technologies) may help achieve food security, and bridge the gap between production goals, rural livelihoods and long-term environmental benefits (Garnett et al. 2013; Václavík et al. 2013; Vanlauwe et al. 2014; Zabel et al. 2019; Seppelt et al. 2020).

Our research has several limitations that suggest avenues for future investigations. First, due to data constraints, our analysis only used nitrogen input as the indicator for land-use intensity (Kleijn et al. 2009). This metric is reasonable for comparing land systems in developed economies that involve nitrogen fertilizer applications, but may be a poor proxy if we were intending to compare smallholder farming in Africa with those in Europe or North America. In addition, there are other agricultural inputs (e.g. water, labor, and pesticide) and management aspects (e.g. stocking density, tillage regimes, and disturbance frequency) that are also critical contributors to the full matrix of land-use intensity (Meyfroidt et al. 2018; Beckmann et al. 2019). Future research is thus needed to test whether our propositions are generalizable to other aspects of land-use intensity, and what the multiplicative effects of land-use intensity are, in conjunction with landscape patterns, for ecosystem service relationships. Second, our synthesis uses one contemporary snapshot of ecosystem service estimates from multiple case studies; we did not assess temporal dynamics. Yet it has been noted the need of embracing spatial-temporal dynamic perspectives in managing ecosystem services and their relationships (Renard et al. 2015; Qiu et al. 2018a). Hence, studies are especially encouraged to assess how effects of land use on ecosystem service relationships change over time, either from a retrospective (e.g. landscape legacy effects) (Dallimer et al. 2015; Tomscha and Gergel 2016; Ziter et al. 2017; Meter et al. 2018), or prospective (e.g. future climate and other environmental changes) (Motew et al. 2018; Qiu et al. 2018a) lens. Third, given the correlational nature of our research, more efforts such as seeking for multiple lines of evidence (Game et al. 2018; Qiu et al. 2018c) or using large-scale experimental manipulations (e.g. Schulte et al. 2017) and observations (e.g. Felipe Lucia et al., 2018) would be necessary, especially to address causal mechanisms that help predict land-use effects on ecosystem service relationships. Moreover, indicators of ecosystem services were standardized (to 0-1) so that they can be comparable across case studies. Such scaling, while imperative, could potentially affect intersection points and certain relationships that may depend on absolute ecosystem service values. Such standardization may also not capture how much absolute amount of ecosystem services is produced by a landscape and needed by its inhabitants. Further, if at all possible, it is crucial to use independent datasets (e.g. proxies unrelated to land use/cover) to quantify indicators of ecosystem services, and avoid potential confounding factors in interpreting effects of landscape pattern and land-use intensity on ecosystem service relationships. Finally, spatial scales (i.e. spatial unit of ecosystem service estimates) and landscape configuration are additional components of landscape pattern that differ across studies and could potentially alter ecosystem service relationships (Cavender-Bares et al. 2015; Qiu and Turner 2015; Raudsepp-Hearne and Peterson 2016). While we attempted to draw some insights regarding whether our results are robust to varying spatial scales of analysis, their effects need to be further addressed and teased apart as more consistent data across studies are available. It is important to note that our results were based on datasets from a small number of case studies, which might affect the extrapolation of our conclusions. Future attention on mechanism-driven, modeling-based factorial experiments, or establishment of research networks (e.g. Programme on Ecosystem Change and Society, and the Long-Term Socio-Ecological Research) (Balvanera et al. 2017; Angelstam et al. 2019) and databases for ecosystem services (Mitchell et al. 2015; Spake et al. 2017; Dade et al. 2018; Qiu 2019) may be promising to further disentangle the relative influences of land use on ecosystem service relationships. These coherent community efforts can also help test whether our propositions are generally applicable across scales and social-ecological contexts (Cavender-Bares et al. 2015).

#### **Conclusions**

Understanding how to manage production landscapes to feed a growing population while sustaining water, climate, and cultural ecosystem services vital for human society remains a grand challenge. We present a conceptual framework encompassing three propositions on how land use could affect ecosystem service relationships, contributing to an emerging literature that examines multi-faceted land-use effects on ecosystem services. Using a synthesis approach, our study empirically demonstrates the contextdependencies in ecosystem service relationships across distinct regional social-ecological systems. Overall, our results show that with high-intensity land uses, food production and regulating services can be both sustained only with less dominance of agricultural lands at the landscape scale, whereas with low-intensity land uses, these services can be sustained with greater dominance of agriculture. Our research reveals that land-use intensity enhances the tradeoffs among ecosystem services, and can interact with landscape composition to determine the response behaviors and intersection points in tradeoffs among food, water and climate regulation services.

# **Acknowledgments**

This work was the collective efforts originated from two workshops from 2015-2017 on the synthesis of ecosystem services bundles that were financially supported by the Programme on Ecosystem Change and Society (PECS) and took place at the Stockholm, Sweden (FORMAS grant #SEEN to GP and AN). We appreciate the constructive comments from Maria Felipe-Lucia that help improve the earlier draft of this manuscript. JQ also acknowledges the USDA National Institute of Food and Agriculture, Hatch (FLA-FTL-005640) and McIntire-Stennis (1014703) projects for partial financial support of this work.

# Data availability statement

All data used in this research will be made available upon requests.

# Disclosure of potential conflicts of interest

No potential conflict of interest was reported by the author(s).

### **ORCID**

Jiangxiao Qiu http://orcid.org/0000-0002-3741-5213 Cibele Queiroz http://orcid.org/0000-0003-1124-306X Elena M. Bennett http://orcid.org/0000-0003-3944-2925 Anna F. Cord http://orcid.org/0000-0003-3183-8482 Emilie Crouzat http://orcid.org/0000-0001-5765-6543 Sandra Lavorel (b) http://orcid.org/0000-0002-7300-2811 Joachim Maes (D) http://orcid.org/0000-0002-8272-1607 Megan Meacham http://orcid.org/0000-0003-3626-967X Albert V. Norström http://orcid.org/0000-0002-0706-

Garry D. Peterson (b) http://orcid.org/0000-0003-0173-0112 Ralf Seppelt (b) http://orcid.org/0000-0002-2723-7150

### References

Allan E, Manning P, Alt F, Binkenstein J, Blaser S, Blüthgen N, Böhm S, Grassein F, Hölzel N, Klaus VH, et al. 2015. Land use intensification alters ecosystem multifunctionality via loss of biodiversity and changes



- to functional composition. Ecol Lett. 18:834-843. doi:10.1111/ele.12469.
- Anderson BJ, Armsworth PR, Eigenbrod F, Thomas CD, Gillings S, Heinemeyer A, Roy DB, Gaston KJ. 2009. Spatial covariance between biodiversity and other ecosystem service priorities. J Appl Ecol. 46:888-896. doi:10.1111/j.1365-2664.2009.01666.x.
- Angelstam P, Manton M, Elbakidze M, Sijtsma F, Adamescu MC, Avni N, Beja P, Bezak P, Zyablikova I, Cruz F, et al. 2019. LTSER platforms as a place-based transdisciplinary research infrastructure: learning landscape approach through evaluation. Landsc Ecol. 34:1461-1484. doi:10.1007/s10980-018-0737-6.
- Bai Y, Wu J, Clark CM, Naeem S, Pan Q, Huang J, Zhang L, Han X. 2010. Tradeoffs and thresholds in the effects of nitrogen addition on biodiversity and ecosystem functioning: evidence from inner Mongolia Grasslands. Glob Chang Biol. 16:358-372. doi:10.1111/ j.1365-2486.2009.01950.x.
- Balvanera P, Daw TM, Gardner TA, Martín-López B, Norström AV, Speranza CI, Spierenburg M, Bennett EM, Farfan M, Hamann M, et al. 2017. Key features for more successful place-based sustainability research on social-ecological systems: a Programme on Ecosystem Change and Society (PECS) perspective. Ecol Soc. 22:14. doi:10.5751/ES-08826-220114.
- Beckmann M, Gerstner K, Akin-Fajiye M, Ceauşu S, Kambach S, Kinlock NL, Phillips HRP, Verhagen W, Gurevitch J, Klotz S, et al. 2019. Conventional land-use intensification reduces species richness and increases production: a global meta-analysis. Glob Chang Biol. 25:1941-1956. doi:10.1111/gcb.14606.
- Bennett EM, Cramer W, Begossi A, Cundill G, Díaz S, Egoh BN, Geijzendorffer IR, Krug CB, Lavorel S, Lazos E, et al. 2015. Linking biodiversity, ecosystem services, and human well-being: three challenges for designing research for sustainability. Curr Opin Environ Sustain. 14:76-85. doi:10.1016/j.cosust.2015.03.007.
- Bennett EM, Peterson GD, Gordon LJ. 2009. Understanding relationships among multiple ecosystem services. Ecol Lett. 12:1394-1404. doi:10.1111/j.1461-0248.2009.01387.x.
- Bobbink R, Hicks K, Galloway J, Spranger T, Alkemade R, Ashmore M, Bustamante M, Cinderby S, Davidson E, Dentener F. 2010. Global assessment of nitrogen deposition effects on terrestrial plant diversity: a synthesis. Ecol Appl. 20:30-59. doi:10.1890/08-1140.1.
- Cardinale BJ, Duffy JE, Gonzalez A, Hooper DU, Perrings C, Venail P, Narwani A, Mace GM, Tilman D, Wardle DA, et al. 2012. Biodiversity loss and its impact on humanity. Nature. 486:59-67. doi:10.1038/nature11148.
- Carpenter SR, Mooney HA, Agard J, Capistrano D, DeFries RS, Díaz S, Dietz T, Duraiappah AK, Oteng-Yeboah A, Pereira HM, et al. 2009. Science for managing ecosystem services: beyond the Millennium Ecosystem Assessment. Proc National Acad Sci. 106:1305-1312. doi:10.1073/pnas.0808772106.
- Cavender-Bares J, Balvanera P, King E, Polasky S. 2015. Ecosystem service trade-offs across global contexts and scales. Ecol Soc. 20. doi:10.5751/ES-07137-200122
- Chillo V, Vázquez DP, Amoroso MM, Bennett EM. 2018. Landuse intensity indirectly affects ecosystem services mainly through plant functional identity in a temperate forest. Funct Ecol. 32:1390-1399. doi:10.1111/1365-2435.13064.
- Cimon-Morin J, Darveau M, Poulin M. 2013. Fostering synergies between ecosystem services and biodiversity in conservation planning: a review. Biol Conserv. 166:144-154. doi:10.1016/j.biocon.2013.06.023.

- Cord AF, Bartkowski B, Beckmann M, Dittrich A, Hermans-Neumann K, Kaim A, Lienhoop N, Locher-Krause K, Priess J, Schröter-Schlaack C. 2017. Towards systematic analyses of ecosystem service trade-offs and synergies: main concepts, methods and the road ahead. Ecosyst Services. 28:264-272. doi:10.1016/j.ecoser.2017.07.012.
- Core Team R. 2016. R: a language and environment for statistical computing. Vienna (Austria): R Foundation for Statistical Computing. https://www.R-project.org/
- Crouzat E, Mouchet M, Turkelboom F, Byczek C, Meersmans J, Berger F, Verkerk PJ, Lavorel S. 2015. Assessing bundles of ecosystem services from regional to landscape scale: insights from the French Alps. J Appl Ecol. 52:1145-1155. doi:10.1111/1365-2664.12502.
- Dade MC, Mitchell MGE, McAlpine CA, Rhodes JR. 2018. Assessing ecosystem service trade-offs and synergies: the need for a more mechanistic approach. Ambio. 48:
- Dallimer M, Davies ZG, Diaz-Porras DF, Irvine KN, Maltby L, Warren PH, Armsworth PR, Gaston KJ. 2015. Historical influences on the current provision of multiple ecosystem services. Global Environ Change. 31:307-317. doi:10.1016/j.gloenvcha.2015.01.015.
- DeFries RS, Foley JA, Asner GP. 2004. Land-use choices: balancing human needs and ecosystem function. Front Ecol Environ. 2:249-257. doi:10.1890/1540-9295(2004) 002[0249:LCBHNA]2.0.CO;2.
- Díaz S, Settele J, Brondízio ES, Ngo HT, Agard J, Arneth A, Balvanera P, Brauman KA, Butchart SHM, Chan KMA, et al. 2019. Pervasive human-driven decline of life on Earth points to the need for transformative change. Science. 366(6471):eaax3100. doi:10.1126/science.aax3100
- Dittrich A, Von Wehrden H, Abson DJ, Bartkowski B, Cord AF, Fust P, Hoyer C, Kambach S, Meyer MA, Radzevičiūtė R. 2017. Mapping and analysing historical indicators of ecosystem services in Germany. Ecol Indic. 75:101-110. doi:10.1016/j.ecolind.2016.12.010.
- Duncan C, Thompson JR, Pettorelli N. 2015. The quest for a mechanistic understanding of biodiversity-ecosystem services relationships. Proceedings of the Royal Society B: Biological Sciences. 282: 20151348.
- Ellis EC, Pascual U, Mertz O. 2019. Ecosystem services and nature's contribution to people: negotiating diverse values and trade-offs in land systems. Curr Opin Environ Sustain. 38:86-94. doi:10.1016/j.cosust.2019.0 5.001.
- Feld CK, Martins Da Silva P, Paulo Sousa J, De Bello F, Bugter R, Grandin U, Hering D, Lavorel S, Mountford O, Pardo I, et al. 2009. Indicators of biodiversity and ecosystem services: a synthesis across ecosystems and spatial scales. Oikos. 118:1862-1871. doi:10.1111/j.1600-0706.2009.17860.x.
- Felipe-Lucia MR, Soliveres S, Penone C, Manning P, van der Plas F, Boch S, Prati D, Ammer C, Schall P, Gossner MM. 2018. Multiple forest attributes underpin the supply of multiple ecosystem services. Nat Commun. 9:4839. doi:10.1038/s41467-018-07082-4.
- Galloway JN, Townsend AR, Erisman JW, Bekunda M, Cai Z, Freney JR, Martinelli LA, Seitzinger SP, Sutton MA. 2008. Transformation of the nitrogen cycle: recent trends, questions, and potential solutions. Science. 320:889-892. doi:10.1126/science.1136674.
- Game ET, Tallis H, Olander L, Alexander SM, Busch J, Cartwright N, Kalies EL, Masuda YJ, Mupepele A-C, Qiu J. 2018. Cross-discipline evidence principles for sustainability policy. Nat Sustain. 1:452. doi:10.1038/ s41893-018-0141-x.



- Gardner RH, Milne BT, Turnei MG, O'Neill RV. 1987. Neutral models for the analysis of broad-scale landscape pattern. Landsc Ecol. 1:19-28. doi:10.1007/BF02275262.
- Garnett T, Appleby MC, Balmford A, Bateman IJ, Benton TG, Bloomer P, Burlingame B, Dawkins M, Dolan L, Fraser D. 2013. Sustainable intensification in agriculture: premises and policies. Science. 341:33-34. doi:10.1126/science.1234485.
- Gerstner K, Dormann CF, Stein A, Manceur AM, Seppelt R. 2014. Effects of land use on plant diversity-A global meta-analysis. J Appl Ecol. 51:1690-1700. doi:10.1111/1365-2664.12329.
- Goldstein JH, Caldarone G, Duarte TK, Ennaanay D, Hannahs N, Mendoza G, Polasky S, Wolny S, Daily GC. 2012. Integrating ecosystem-service tradeoffs into land-use decisions. Proc National Acad Sci. 109:7565-7570. doi:10.1073/pnas.1201040109.
- Gong J, Liu D, Zhang J, Xie Y, Cao E, Li H. 2019. Tradeoffs/synergies of multiple ecosystem services based on land use simulation in a mountain-basin area, western China. Ecol Indic. 99:283-293. doi:10.1016/j. ecolind.2018.12.027.
- Graves RA, Pearson SM, Turner MG. 2017. Species richness alone does not predict cultural ecosystem service value. Proc National Acad Sci. 114:3774-3779. doi:10.10 73/pnas.1701370114.
- Grêt-Regamey A, Weibel B, Bagstad KJ, Ferrari M, Geneletti D, Klug H, Schirpke U, Tappeiner U. 2014. On the effects of scale for ecosystem services mapping. PLoS One. 9:e112601. doi:10.1371/journal.pone.0112601.
- Gustafson EJ. 1998. Quantifying landscape spatial pattern: what is the state of the art? Ecosystems. 1:143-156. doi:10.1007/s100219900011.
- Hölting L, Beckmann M, Volk M, Cord AF. 2019. Multifunctionality assessments - more than assessing multiple ecosystem functions and services? A quantitative literature review. Ecol Indic. 103:226-235. doi:10.1016/j.ecolind.2019.04.009.
- Howe C, Suich H, Vira B, Mace GM. 2014. Creating win-wins from trade-offs? Ecosystem services for human well-being: a meta-analysis of ecosystem service trade-offs and synergies in the real world. Global Environ Change. 28:263-275. doi:10.1016/j.gloenvcha. 2014.07.005.
- Imhoff ML, Bounoua L, Ricketts T, Loucks C, Harriss R, Lawrence WT. 2004. Global patterns in human consumption of net primary production. Nature. 429:870-873. doi:10.1038/nature02619.
- IPBES. 2019. Global assessment report on biodiversity and ecosystem services of the intergovernmental sciencepolicy platform on biodiversity and ecosystem services. In: Brondizio ES, Settele J, Díaz S, Ngo HT, editors. IPBES secretariat. Bonn: Germany. XXX pages.
- Isbell F, Calcagno V, Hector A, Connolly J, Harpole WS, Reich PB, Scherer-Lorenzen M, Schmid B, Tilman D, Van Ruijven J, et al. 2011. High plant diversity is needed to maintain ecosystem services. Nature. 477:199-202. doi:10.1038/nature10282.
- Isbell F, Gonzalez A, Loreau M, Cowles J, Díaz S, Hector A, Mace GM, Wardle DA, O'Connor MI, Duffy JE, et al. 2017. Linking the influence and dependence of people on biodiversity across scales. Nature. 546:65-72. doi:10.1038/nature22899.
- Jaynes DB, Colvin TS, Karlen DL, Cambardella CA, Meek DW. 2001. Nitrate loss in subsurface drainage as affected by nitrogen fertilizer rate. J Environ Qual. 30:1305-1314. doi:10.2134/jeq2001.3041305x.

- Kleijn D, Kohler F, Báldi A, Batáry P, Concepción ED, Clough Y, Díaz M, Gabriel D, Holzschuh A, Knop E, et al. 2009. On the relationship between farmland biodiversity and land-use intensity in Europe. Proc Royal Soc London B: Biol Sci. 276:903-909.
- Koh LP, Ghazoul J. 2010. Spatially explicit scenario analysis for reconciling agricultural expansion, forest protection, and carbon conservation in Indonesia. Proc National Acad Sci. 107:11140-11144. doi:10.1073/pnas.1000530107.
- Kremen C, Williams NM, Aizen MA, Gemmill-Herren B, LeBuhn G, Minckley R, Packer L, Potts SG, Roulston T, Steffan-Dewenter I, et al. 2007. Pollination and other ecosystem services produced by mobile organisms: a conceptual framework for the effects of land-use change. Ecol Lett. 10:299-314. doi:10.1111/j.1461-0248.2007.01018.x.
- Lamy T, Liss KN, Gonzalez A, Bennett EM. 2016. Landscape structure affects the provision of multiple ecosystem services. Environ Res Lett. 11:124017. doi:10.1088/1748-9326/11/12/124017.
- Lavorel S, Grigulis K. 2012. How fundamental plant functional trait relationships scale-up to trade-offs and synergies in ecosystem services. Journal of Ecol. 100:128-140. doi:10.1111/j.1365-2745.2011.01914.x.
- Lee H, Lautenbach S. 2016. A quantitative review of relationships between ecosystem services. Ecol Indic. 66:340-351. doi:10.1016/j.ecolind.2016.02.004.
- Li Y, Zhang L, Qiu J, Yan J, Wan L, Wang P, Hu N, Cheng W, Fu B. 2017. Spatially explicit quantification of the interactions among ecosystem services. Landsc Ecol. 32:1181-1199. doi:10.1007/s10980-017-0527-6.
- Lindborg R, Gordon LJ, Malinga R, Bengtsson J, Peterson G, Bommarco R, Deutsch L, Gren Å, Rundlöf M, Smith HG. 2017. How spatial scale shapes the generation and management of multiple ecosystem services. Ecosphere. 8:e01741. doi:10.1002/ecs2.1741.
- Mastrangelo ME, Weyland F, Villarino SH, Barral MP, Nahuelhual L, Laterra P. 2014. Concepts and methods for landscape multifunctionality and a unifying framework based on ecosystem services. Landsc Ecol. 29:345-358. doi:10.1007/s10980-013-9959-9.
- Meacham M, Queiroz C, Norström A, Peterson G. 2016. Social-ecological drivers of multiple ecosystem services: what variables explain patterns of ecosystem services across the Norrström drainage basin? Ecol Soc. 21. doi:10.5751/ES-08077-210114
- Meter KJV, Cappellen PV, Basu NB. 2018. Legacy nitrogen may prevent achievement of water quality goals in the Gulf of Mexico. Science: eaar4462. 360(6387): 427-430.
- Meyfroidt P, Roy Chowdhury R, de Bremond A, Ellis EC, Erb K-H, Filatova T, Garrett RD, Grove JM, Heinimann A, Kuemmerle T, et al. 2018. Middle-range theories of land system change. Global Environ Change. 53:52-67. doi:10.1016/j.gloenvcha.2018.08.006.
- Mitchell MGE, Bennett EM, Gonzalez A. 2013. Linking Connectivity and Ecosystem Provision: current Knowledge and Research Gaps. Ecosystems. 16:894-908. doi:10.1007/s10021-013-9647-2.
- Mitchell MGE, Bennett EM, Gonzalez A. 2015. Strong and nonlinear effects of fragmentation on ecosystem service provision at multiple scales. Environ Res Lett. 10:094014. doi:10.1088/1748-9326/10/9/094014.
- Motew M, Booth EG, Carpenter SR, Chen X, Kucharik CJ. 2018. The synergistic effect of manure supply and extreme precipitation on surface water quality. Environ Res Lett. 13:044016. doi:10.1088/1748-9326/aaade6.
- Mouchet MA, Lamarque P, Martín-López B, Crouzat E, Gos P, Byczek C, Lavorel S. 2014. An interdisciplinary



- methodological guide for quantifying associations between ecosystem services. Global Environ Change. 28:298-308. doi:10.1016/j.gloenvcha.2014.07.012.
- Mueller ND, West PC, Gerber JS, MacDonald GK, Polasky S, Foley JA. 2014. A tradeoff frontier for global nitrogen use and cereal production. Environ Res Lett. 9:054002. doi:10.1088/1748-9326/9/5/054002.
- Nelson E, Mendoza G, Regetz J, Polasky S, Tallis H, Cameron K, Chan M, Daily GC, Goldstein J, Kareiva PM, et al. 2009. Modeling multiple ecosystem services, biodiversity conservation, commodity production, and tradeoffs at landscape scales. Front Ecol Environ. 7:4-11.
- Oteros-Rozas E, Martín-López B, Daw TM, Bohensky EL, Butler JRA, Hill R, Martin-Ortega J, Quinlan A, Ravera F, Ruiz-Mallén I, et al. 2015. Participatory scenario planning in place-based social-ecological research: insights and experiences from 23 case studies. Ecol Soc. 20. doi:10.5751/ES-07985-200432
- Palomo I, Dujardin Y, Midler E, Robin M, Sanz MJ, Pascual U. 2019. Modeling trade-offs across carbon sequestration, biodiversity conservation, and equity in the distribution of global REDD+ funds. Proc National Acad Sci. 116:22645-22650. doi:10.1073/pnas.19086831
- Petz K, Alkemade R, Bakkenes M, Schulp CJE, van der Velde M, Leemans R. 2014. Mapping and modelling trade-offs and synergies between grazing intensity and ecosystem services in rangelands using global-scale datasets and models. Global Environ Change. 29:223-234. doi:10.1016/j.gloenvcha.2014.08.007.
- Pickett ST. 1989. Space-for-time substitution as an alternative to long-term studies. In Gene EL, editor. Longterm Studies in Ecology. New York (NY): Springer; p.
- Potter PN, Ramankutty N, Bennett EM, Donner SD. Global fertilizer and manure, Version 1: nitrogen fertilizer application. Palisades (NY):NASA Socioeconomic Data and Applications Center (SEDAC); 2011. doi:10.7927/ H4Q81B0R
- Power AG. 2010. Ecosystem services and agriculture: tradeoffs and synergies. Philosophical Trans Royal Soc London B: Biol Sci. 365:2959-2971. doi:10.1098/ rstb.2010.0143.
- Qiao X, Gu Y, Zou C, Xu D, Wang L, Ye X, Yang Y, Huang X. 2019. Temporal variation and spatial scale dependency of the trade-offs and synergies among multiple ecosystem services in the Taihu Lake Basin of China. Sci Total Environ. 651:218-229. doi:10.1016/j. scitotenv.2018.09.135.
- Qiu J. 2019. Effects of landscape pattern on pollination, pest control, water quality, flood regulation, and cultural ecosystem services: a literature review and future research prospects. Current Landscape Ecol Rep. 4:113-124. doi:10.1007/s40823-019-00045-5.
- Qiu J, Carpenter SR, Booth EG, Motew M, Zipper SC, Kucharik CJ, Chen X, Loheide SP, Seifert J, Turner MG. 2018a. Scenarios reveal pathways to sustain future ecosystem services in an agricultural landscape. Ecol Appl. 28:119-134. doi:10.1002/eap.1633.
- Qiu J, Carpenter SR, Booth EG, Motew M, Zipper SC, Kucharik CJ, Turner MG. 2018b. Understanding relationships among ecosystem services across spatial scales and over time. Environ Res Lett. 13:054020. S. P. L. II. doi:10.1088/1748-9326/aabb87
- Qiu J, Game ET, Tallis H, Olander LP, Glew L, Kagan JS, Kalies EL, Michanowicz D, Phelan J, Polasky S. 2018c. Evidence-based causal chains for linking health,

- development, and conservation actions. BioScience. 68:182-193. doi:10.1093/biosci/bix167.
- Qiu J, Turner MG. 2013. Spatial interactions among ecosystem services in an urbanizing agricultural watershed. Proc National Acad Sci. 110:12149-12154. doi:10.1073/ pnas.1310539110.
- Qiu J, Turner MG. 2015. Importance of landscape heterogeneity in sustaining hydrologic ecosystem services in an agricultural watershed. Ecosphere. 6:1-19. doi:10.1890/ ES15-00312.1.
- Qiu J, Zipper SC, Motew M, Booth EG, Kucharik CJ, Loheide SP. 2019. Nonlinear groundwater influence on biophysical indicators of ecosystem services. Nat Sustain. 2:475. doi:10.1038/s41893-019-0278-2.
- Queiroz C, Meacham M, Richter K, Norström AV, Andersson E, Norberg J, Peterson G. 2015. Mapping bundles of ecosystem services reveals distinct types of multifunctionality within a Swedish landscape. AMBIO. 44:89–101. doi:10.1007/s13280-014-0601-0.
- Ramankutty N, Evan AT, Monfreda C, Foley JA. 2008. Farming the planet: 1. Geographic distribution of global agricultural lands in the year 2000. Global Biogeochem Cycles. 22:GB1003. doi:10.1029/2007GB002952.
- Rasmussen LV, Coolsaet B, Martin A, Mertz O, Pascual U, Corbera E, Dawson N, Fisher JA, Franks P, Ryan CM. 2018. Social-ecological outcomes of agricultural inten-sification. Nat Sustain. 1:275-282. doi:10.1038/s41893-018-0
- Raudsepp-Hearne C, Peterson G. 2016. Scale and ecosystem services: how do observation, management, and analysis shift with scale—lessons from Québec. Ecol Soc. 21. doi:10.5751/ES-08605-210316
- Raudsepp-Hearne C, Peterson GD, Bennett EM. 2010. Ecosystem service bundles for analyzing tradeoffs in landscapes. Proc National Acad 107:5242-5247. doi:10.1073/pnas.0907284107.
- Renard D, Rhemtulla JM, Bennett EM. 2015. Historical dynamics in ecosystem service bundles. Proc National Acad Sci. 112:13411-13416. doi:10.1073/ pnas.1502565112.
- Reyers B, Biggs R, Cumming GS, Elmqvist T, Hejnowicz AP, Polasky S. 2013. Getting the measure of ecosystem services: a social-ecological approach. Front Ecol Environ. 11:268-273. doi:10.1890/120144.
- Rodríguez JP, Beard TD Jr, Bennett EM, Cumming GS, Cork SJ, Agard J, Dobson AP, Peterson GD. 2006. Trade-offs across Space, Time, and Ecosystem Services. Ecol Soc. 11:28. doi:10.5751/ES-01667-110128.
- Santos-Martín F, Zorrilla-Miras P, Palomo I, Montes C, Benayas J, Maes J. 2019. Protecting nature is necessary but not sufficient for conserving ecosystem services: a comprehensive assessment along a gradient of land-use intensity in Spain. Ecosyst Serv. 35:43-51. doi:10.1016/j.ecoser.2018.11.006.
- Schulte LA, Niemi J, Helmers MJ, Liebman M, Arbuckle JG, James DE, Kolka RK, O'Neal ME, Tomer MD, Tyndall JC, et al. 2017. Prairie strips improve biodiversity and the delivery of multiple ecosystem services from corn-soybean croplands. Proc National Acad Sci. 114:11247-11252. doi:10.1073/ pnas.1620229114.
- Seppelt R, Arndt C, Martin EA, Beckman M, Hertel TW. 2020. Deciphering the biodiversity-production mutualism in the global food security debate. Tren Ecol Evol. 35:1011-1020. doi:10.1016/j.tree.2020.06.012.
- Seppelt R, Beckmann M, Ceauşu S, Cord AF, Gerstner K, Gurevitch J, Kambach S, Klotz S, Mendenhall C,



- Phillips HRP, et al. 2016. Harmonizing biodiversity conservation and productivity in the context of increasing demands on landscapes. BioScience. 66:890-896. doi:10. 1093/biosci/biw004.
- Seppelt R, Manceur A, Liu J, Fenichel E, Klotz S. 2014. Synchronized peak-rate years of global resources use. Ecol Soc. 19. doi:10.5751/ES-07039-190450
- Spake R, Lasseur R, Crouzat E, Bullock JM, Lavorel S, Parks KE, Schaafsma M, Bennett EM, Maes J, Mulligan M, et al. 2017. Unpacking ecosystem service bundles: towards predictive mapping of synergies and trade-offs between ecosystem services. Global Environ Change. 47:37–50. doi:10.1016/j.gloenvcha.2017.08.004.
- Tallis H, Polasky S. 2009. Mapping and valuing ecosystem services as an approach for conservation and naturalresource management. Ann N Y Acad Sci. 1162:265-283. doi:10.1111/j.1749-6632.2009.04152.x.
- Tomscha S, Gergel S. 2016. Ecosystem service trade-offs and synergies misunderstood without landscape history. Ecol Soc. 21. doi:10.5751/ES-08345-210143
- Tscharntke T, Klein AM, Kruess A, Steffan-Dewenter I, Thies C. 2005. Landscape perspectives on agricultural intensification and biodiversity - ecosystem service management. Ecol Lett. 8:857-874. doi:10.1111/j.1461-0248.2005.00782.x.
- Turner BL, Doolittle WE. 1978. The concept and measure of agricultural intensity. Prof Geogr. 30:297-301. doi:10.1111/j.0033-0124.1978.00297.x.
- Turner KG, Odgaard MV, Bøcher PK, Dalgaard T, Svenning J-C. 2014. Bundling ecosystem services in Denmark: trade-offs and synergies in a cultural landscape. Landsc Urban Plan. 125:89-104. doi:10.1016 /j.landurbplan.2014.02.007.
- Václavík T, Lautenbach S, Kuemmerle T, Seppelt R. 2013. Mapping global land system archetypes. Global Environ Change. 23:1637-1647. doi:10.1016/j.gloenvcha.2013.09.004.
- Vallet A, Locatelli B, Levrel H, Wunder S, Seppelt R, Scholes RJ, Oszwald J. 2018. Relationships between

- ecosystem services: comparing methods for assessing tradeoffs and synergies. Ecol Econom. 150:96-106. doi:10.1016/j.ecolecon.2018.04.002.
- Van Asselen S, Verburg PH. 2012. A land system representation for global assessments and land-use modeling. Glob Chang Biol. 18:3125-3148. doi:10.1111/j.1365-2486 .2012.02759.x.
- Vanlauwe B, Coyne D, Gockowski J, Hauser S, Huising J, Masso C, Nziguheba G, Schut M, Van Asten P. 2014. Sustainable intensification and the African smallholder farmer. Curr Opin Environ Sustain. 8:15-22. doi:10.1016 /j.cosust.2014.06.001.
- Vesterinen J, Pouta E, Huhtala A, Neuvonen M. 2010. Impacts of changes in water quality on recreation behavior and benefits in Finland. J Environ Manage. 91:984–994. doi:10.1016/j.jenvman.2009.12.005.
- Vitousek PM, Aber JD, Howarth RW, Likens GE, Matson PA, Schindler DW, Schlesinger WH, Tilman DG. 1997. Human alteration of the global nitrogen cycle: sources and consequences. Ecol Appl. 7: 737-750.
- West PC, Gibbs HK, Monfreda C, Wagner J, Barford CC, Carpenter SR, Foley JA. 2010. Trading carbon for food: global comparison of carbon stocks vs. crop yields on agricultural land. Proc National Acad 107:19645-19648. doi:10.1073/pnas.1011078107.
- Zabel F, Delzeit R, Schneider JM, Seppelt R, Mauser W, Václavík T. 2019. Global impacts of future cropland expansion and intensification on agricultural markets and biodiversity. Nat Commun. 10:2844. doi:10.1038/ s41467-019-10775-z.
- Zhang W, Ricketts TH, Kremen C, Carney K, Swinton SM. 2007. Ecosystem services and dis-services to agriculture. Ecol Econom. 64:253–260. doi:10.1016/j.ecolecon.2007.02.024.
- Ziter C, Graves RA, Turner MG. 2017. How do land-use legacies affect ecosystem services in United States cultural landscapes? Landsc Ecol: 1-14.