

J-DISTAS: creation of interoperable tools for the estimation of field readiness

Carolina Ugarte Nano, Isabelle Cousin, Mathieu Lamandé, Damian Martin,

Marine Lacoste, Guillaume Giot, Pascale Métais

▶ To cite this version:

Carolina Ugarte Nano, Isabelle Cousin, Mathieu Lamandé, Damian Martin, Marine Lacoste, et al.. J-DISTAS: creation of interoperable tools for the estimation of field readiness. Eurosoil 2021, Aug 2021, Genève (virtual), Switzerland. 10.1111/sum.12340). hal-04221519

HAL Id: hal-04221519 https://hal.inrae.fr/hal-04221519

Submitted on 28 Sep 2023

HAL is a multi-disciplinary open access archive for the deposit and dissemination of scientific research documents, whether they are published or not. The documents may come from teaching and research institutions in France or abroad, or from public or private research centers. L'archive ouverte pluridisciplinaire **HAL**, est destinée au dépôt et à la diffusion de documents scientifiques de niveau recherche, publiés ou non, émanant des établissements d'enseignement et de recherche français ou étrangers, des laboratoires publics ou privés.



Distas

J-DISTAS: CREATION OF INTEROPERABLE TOOLS FOR THE ESTIMATION OF FIELD READINESS

Carolina Ugarte Nano^{1,}, Isabelle Cousin², Mathieu Lamande^{3,4}, Damian Martin⁵, Marine Lacoste², Guillaume Giot², Pascale Metais ^{6*}

¹AGHYLE, UniLaSalle, SFR Condorcet FR CNRS 3417, 19, rue Pierre Waguet, 60000 Beauvais, France, ³Agroecology, Aarhus University, Tjele, Denmark, ⁴Faculty of Environmental Sciences and Natural Resource Managment, Norwegian university of Life Sciences, As, Norway, ⁵Agro-Transfert Ressources et Territoires, Estrées Mons, ⁶Arvalis Institut du Végétal, Saint Beauzire, France *corresponding author: p.metais@arvalis.fr

1. Introduction

Sustainable crop production implies high efficiency of field operations and protection of the soil as a natural resource. To fulfill theses two conditions, field operations should be conducted considering field readiness, which is the combination of two factors:

- soil workability = suitability of soil for field operations involving fragmentation
- **soil trafficability** = soil capacity to support machinery during traffic without soil physical degradation

The concept of field readiness allows strategic decisions such as the evolution of cropping systems or the acquisition of agricultural machinery. The tools currently available in France need to be upgraded. The J-DISTAS project (2019-2022) aims to create a prototype of interoperable tools which includes all the aspects linked to the concept of field readiness. It will especially benefit from the Terranimo model, allowing the estimation of the soil compaction risk. This poster presents the global approach of the project and then focus on the assessment of soil workability from field methods.

2. Global approach

The approach used by J-DISTAS tool for determining the achievement of field readiness conditions for a specific field operation is described in Figure 1.

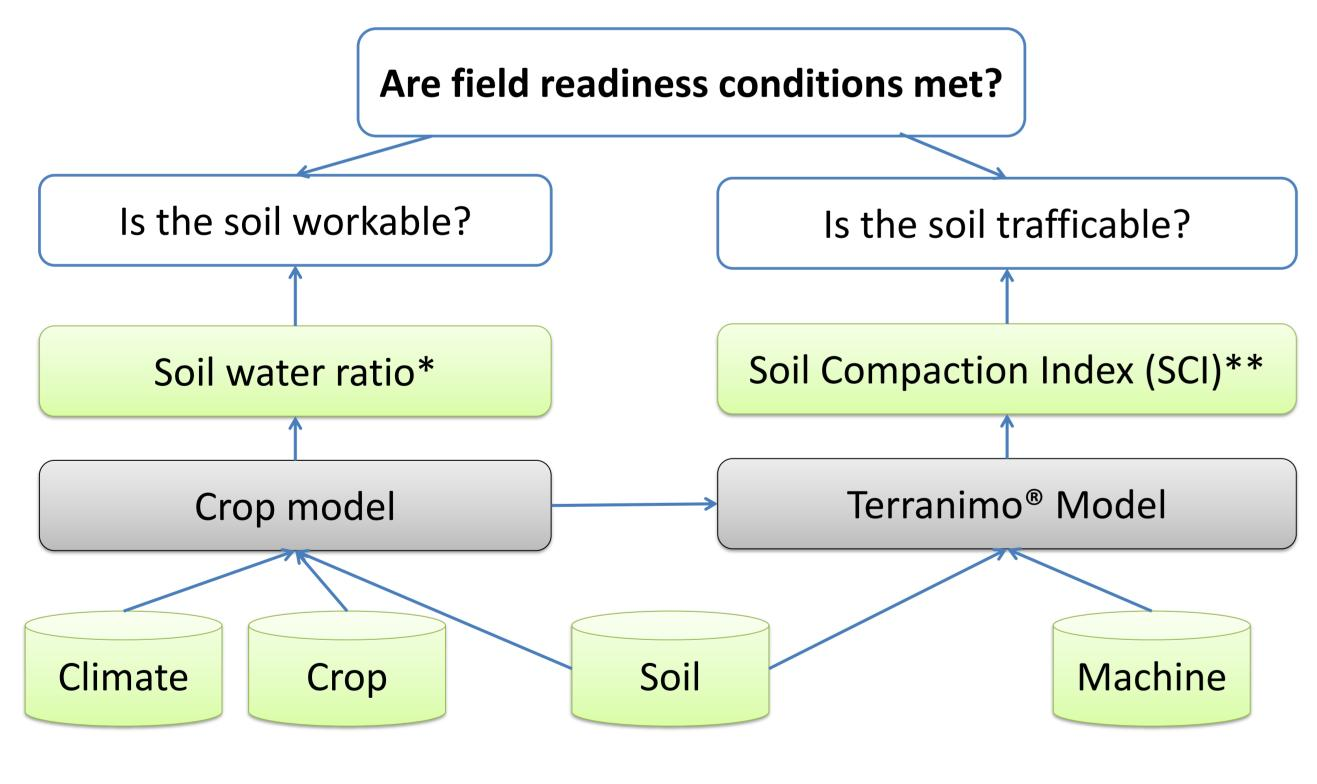
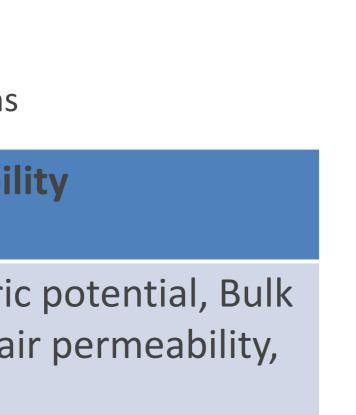


Figure 1 : Functioning of J-DISTAS tool to determine soil readiness. *Soil water ratio is defined in part 3.2 materials and methods ** SCI = log(Pact/Pc) with Pact = vertical stress, Pc= soil strength (Schjønning and Lamandé, 2020)

2.1 Data collected

Table 1 : Example of data collected to characterize field readiness conditions

Field experiment conditions	Workability	Trafficabil
Machine weight and	Soil consistency, soil water	Soil matric
characteristics, wheather,	content, success of the	Density, ai
etc.	operation, etc.	etc.



2.2 Stages for conceiving J-DISTAS tool

1- Identify the data needed for the conception and evaluation of the prototype (done) 2-Build methods and procedures for field and laboratory measurements (done) 3- Carry out field experiments to collect data : 75 fields trials in 2019 and 2020 (done) 4- Analyze the data to identify which minimum conditions should be fulfilled for both workability and trafficability (in progress) 5- Design models to estimate workability, trafficability and field readiness (in progress)

6- Evaluate the models (will start soon)

3. Soil workability assessment

3.1 Background

Soil workability assessment is mainly based from the comparison between soil water content and workability limits derived from water retention curves, among other methods (Obour et al., 2017). Soil workability may also be assessed from consistency limits (i.e. plastic, semi-plastic, crumbly and hard limits). In this work, we are analyzing the relationship between field consistency limits and soil water ratio. Our hypothesis is that the gravimetric soil water ratio can be used as an indicator of soil workability based on its relationship with soil consistency limits.

3.2 Materials and methods

Among the 75 field trials carried out, 37 from 6 experimental sites were used to analyze the relationship between field consistency and soil water ratio. Soil texture in this experimental site are sandy loam, loam, silt loam and silt clay loam. Soil water ratio (w/w_{pF2}) is defined as the ratio between soil gravimetric content at field operation time (w) and water content at field capacity :

- Soil gravimetric water content, w (g/g) is measured at the time of field operation from 6 replicates.
- Water content at field capacity, w_{pF2} (g/g) is obtained from lab measurement by field capacity based on matric potential survey with tensiometers (1 site). Soil consistency at the time of field operation were assessed following the consistencyworkability grid (Figure 2)


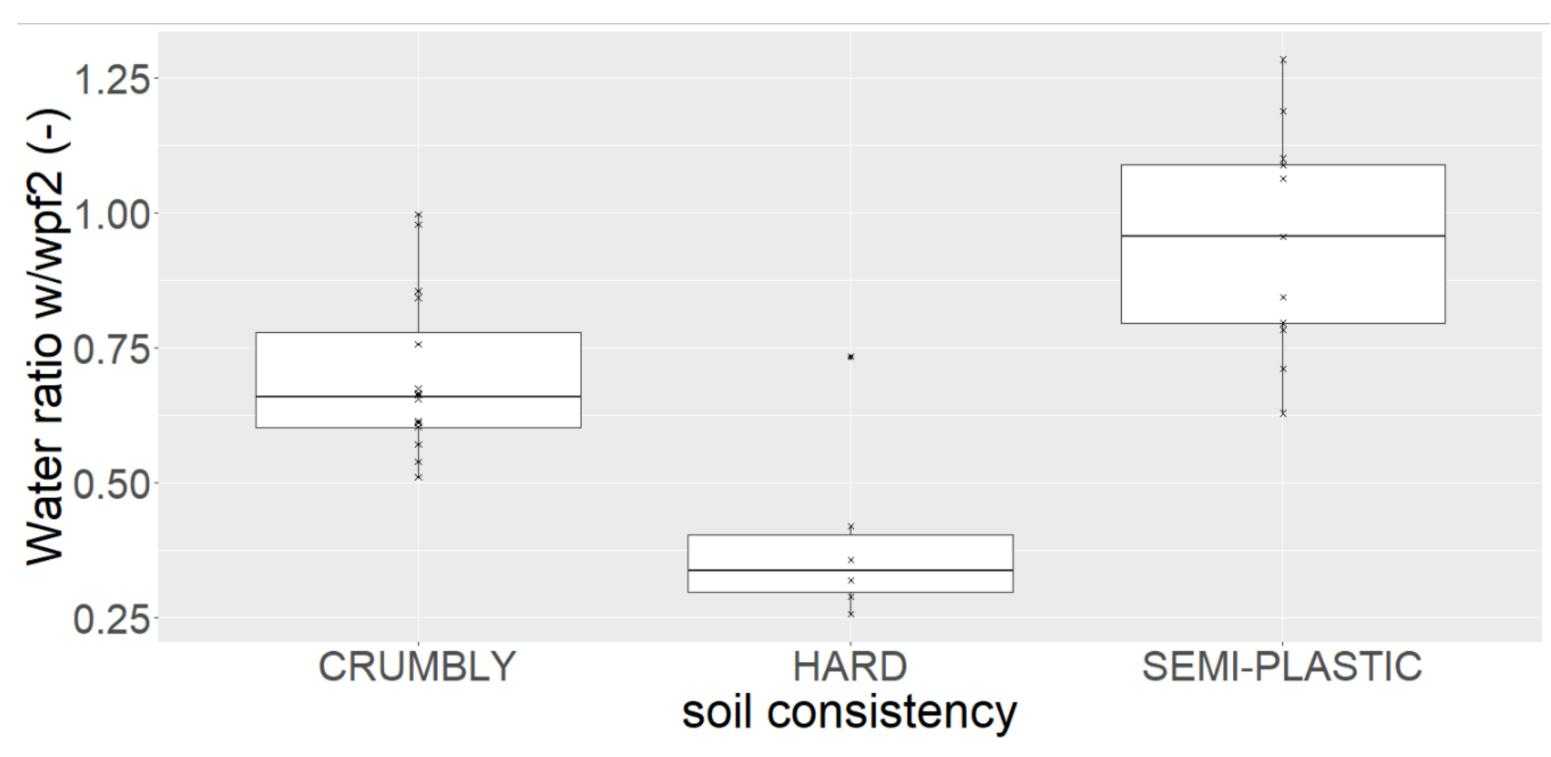


Figure 2 : Consistency-workability grid (adapted from Arvalis-Insitut du Végétal, 2010)

HyProp method (3 sites), Wind method (2 sites) or water content characterization at

3.3 First results and discussions

indicator of soil workability consistency limits



4. Conclusions

We developped a structured approach to evaluate field readiness wich combines severals tools allowing the estimation of th needed indicators (Terranimo model for compaction risk for instance). Work is in progress to define the right calculation methods for each indicator. With regard to soil workability, a relashionship has been demonstrated between field consistency and soil water content. Further analysis is needed to define water content limits for workability in order to predict soil workability.

References

ARVALIS - Institut du végétal, 2010.

Acknowledgments

The authors thank all the contributors to the project. J-DISTAS (January 2019 - June 2022) receives financial contribution from the Special Allocation Fund for Agricultural and Rural Development (or CASDAR) managed by the French Ministry of Agriculture and Food.



Relationship between soil consistency limits and soil water ratio is presented in Figure 3. No plastic consistency was characterized for any of the 37 field workability assessments, according to minimal conditions needed to achieve field operation.

•As expected, the water ratio is lower when field consistency is hard, higher in semiplastic situations and intermediate if soil is crumbly. The water ratio may be used as an

•These data allows to calculate soil water content range for each soil consistency. The next step will be to define relevant thresholds of soil water ratio corresponding to

Arvalis-Institut du Végétal. "Choisir ses outils de travail du sol". Choisir des outils . Paris:

Obour, P. B., et al. "Predicting Soil Workability and Fragmentation in Tillage: A Review." Soil Use and Management, March 2017. (https://doi.org/10.1111/sum.12340)

Schjønning P., Lamandé, M. 2020. "An introduction to Terranimo[®]" Unpublished note, Aarhus University, Dept. Agroecology (<u>www.terranimo.dk</u>)

Figure 3 : Relationship between field soil consistency and soil water ratio, w/w_{nF2}